

**ALLEN TP.
UNION COUNTY
1900**

APPRAISER'S OATH.

The State of Ohio, Union County, ss.

I, _____ Land Appraiser for

_____ Township, in the County of Union, and State of Ohio, do solemnly swear that the return to which this is attached contains a correct description of each parcel of Real Property, within said district, as far as I have been able to ascertain the same, and that the value attached to each parcel in said return is, as I verily believe, the full value thereof. Estimated agreeably to the rules prescribed therefor in the act for levying taxes on all property of this State, according to its true value.

Signed, _____ Appraiser of said Township.

Sworn and subscribed to before me, the undersigned authority, this _____ day of _____ A. D. 1900.

Signed, _____ Auditor of said County.

50

TREASURY

RECEIVED

T	Employed
7	day of
5	day of
6	" "
16	day of
17	" "
18	day of
19	" "
20	day of
23	" "
24	day of
25	" "
26	day of
27	" "
2	day of
3	" "
4	day of
7	" "
8	day of
10	day of
11	" "
14	day of
15	" "
17	day of
18	" "
21	day of
22	" "
23	day of
24	" "
28	day of
29	" "
31	day of
4	day of
5	" "
7	day of

Received of _____

in full of the a/c of _____
\$ 104.80

104
- 2.80
106.80

50

APPRAISER'S ACCOUNT.

TREASURY OF UNION COUNTY.

To Lester W. Bline Land Appraiser of Allen Township, Dr.

THE DATE OF EACH DAY					
Employed in making said Appraisement, was as follows:					
2	day of	March	8	day of	June
5	day of	April	12	day of	"
6	"	"	13	day of	"
16	day of	"	14	day of	"
17	"	"	15	day of	"
18	day of	"	18	day of	"
19	"	"	19	day of	"
20	day of	"	20	day of	"
23	"	"	21	day of	"
24	day of	"	22	day of	"
25	"	"	23	day of	"
26	day of	"	26	day of	"
27	"	"	27	day of	"
2	day of	May	28	day of	"
3	"	"	30	day of	"
4	day of	"			
5	"	"			
8	day of	"			
10	day of	"			
11	"	"			
14	day of	"	2	day of	with Grand
15	"	"	27	day of	Equalization
17	day of	"			
18	"	"			
21	day of	"			
22	"	"			
23	day of	"			
24	"	"			
28	day of	"			
29	"	"			
31	day of	"			
4	day of	June			
5	"	"			
7	day of	"			

For services rendered in appraising the Real Estate of said Township, for the year 1900, occupying 52 days, between the 2nd day of March and the 28th day of June at \$2⁰⁰ per day, \$104⁰⁰

And the said Lester W. Bline being duly sworn, solemnly declares that the number of days herein stated, were necessarily occupied in the appraisement of said Township, and that this account is in all respects just and true.

(Signed) L. W. Bline Appraiser.

Sworn to and subscribed before me, this 18th day of

July 1900
(Signed) Edward M. Fullington
Auditor of said County.

Received, July 18th 1900, of the Auditor of Union County, an order on the Treasurer of said County, for One Hundred Four Dollars, _____ Cents,

in full of the above account.

\$104⁰⁰

Postage \$2.80

(Signed) L. W. Bline Appraiser.

Pd. \$50⁰⁰ June 29th 1900 #2455

" 56.80 July 18th 1900.

104
- 2.80
#106.80

OFFICIAL STATEMENT OF SURVEYS.

No. of Original Survey.	Original Quantity.	Original Proprietors.	Water Course.	Page.	No. of
102	740	Henry Whiting	Darby Creek	2	4606
158	1200	Charles Simms	Darby Creek	3	4610
1502	300	James Denny	Darby Creek	2	481
2598	100	John Hefferlin	Darby Creek	8	488
2669	1000	Richard Stephenson	Darby Creek	7	49
2833	1000	Peter Manifold	Darby Creek	274	5
2875	1000	Samuel Wallace	Darby Creek	8	6
2979	1300	Lucas Sullivant	Darby Creek	9	
2980	800	John M. Gregory	Darby Creek	7	
2981	1000	Andrew Tarborn	Darby Creek	7	
2983	1000	Andrew Tarborn	Darby Creek	10	
3151	1000	William Carter	Darby Creek	5	
3152	200	William Carter	Darby Creek	8	12081
3156	200	Henry Baumgartner	Darby Creek	8	1224
3163	800	Richard Stephenson	Darby Creek	2	
3241	200	O. R. Harrison	Darby Creek	8	
3681	1000	Lucas Sullivant	Darby Creek	2	
3697	100	George M. Creadie	Darby Creek	10	
3741	100	James Wilson	Darby Creek	10	
3742	200	James Wilson	Darby Creek	10	
3748	200	Lucas Sullivant	Darby Creek	8	
3749	600	James Coleman	Darby Creek	274	
3752	100	George Custard	Darby Creek	8	

WE H
Courses, to
Lands and

OFFICIAL STATEMENT OF SURVEYS.

Page.	No. of Original Survey.	Original Quantity.	Original Proprietors.	Water Course.	Page.
2	4606	320	John Gulther	Darby Creek	2 & 3
3	4610	481	Peter Manifold	Darby Creek	10
2	4812	833 ¹ / ₃	Benjamin Boisseau	Darby Creek	8
8	4880	250	John Hays	Darby Creek	2
7	4933	500	Thomas Sears	Darby Creek	3
4	5746	360	James Galloway Jr.	Darby Creek	10
8	6295	120	Zadock Bailey & James Cropper	Darby Creek	10
9	7022	866 ² / ₃	Rice Haggard	Darby Creek	6
7	7772	1000	Walter Dun	Darby Creek	2
7	7822	3337	A. Walke & A. Jones	Darby Creek	9
10	8565	500	W. Dun & N. Hines	Darby Creek	9
5	9796	200	Walter Dun	Darby Creek	9
8	12081 & 12744	82	W. Dun & G. Clark	Darby Creek	2
8	12242 & 12262	140	J. Evans & Wm. Withers	Darby Creek	2 & 3
2	12308	1000	Mazy or Mary Vance	Darby Creek	5
8	14602	40	Henry Massie	Darby Creek	6
3	15309	260	James Galloway	Darby Creek	6

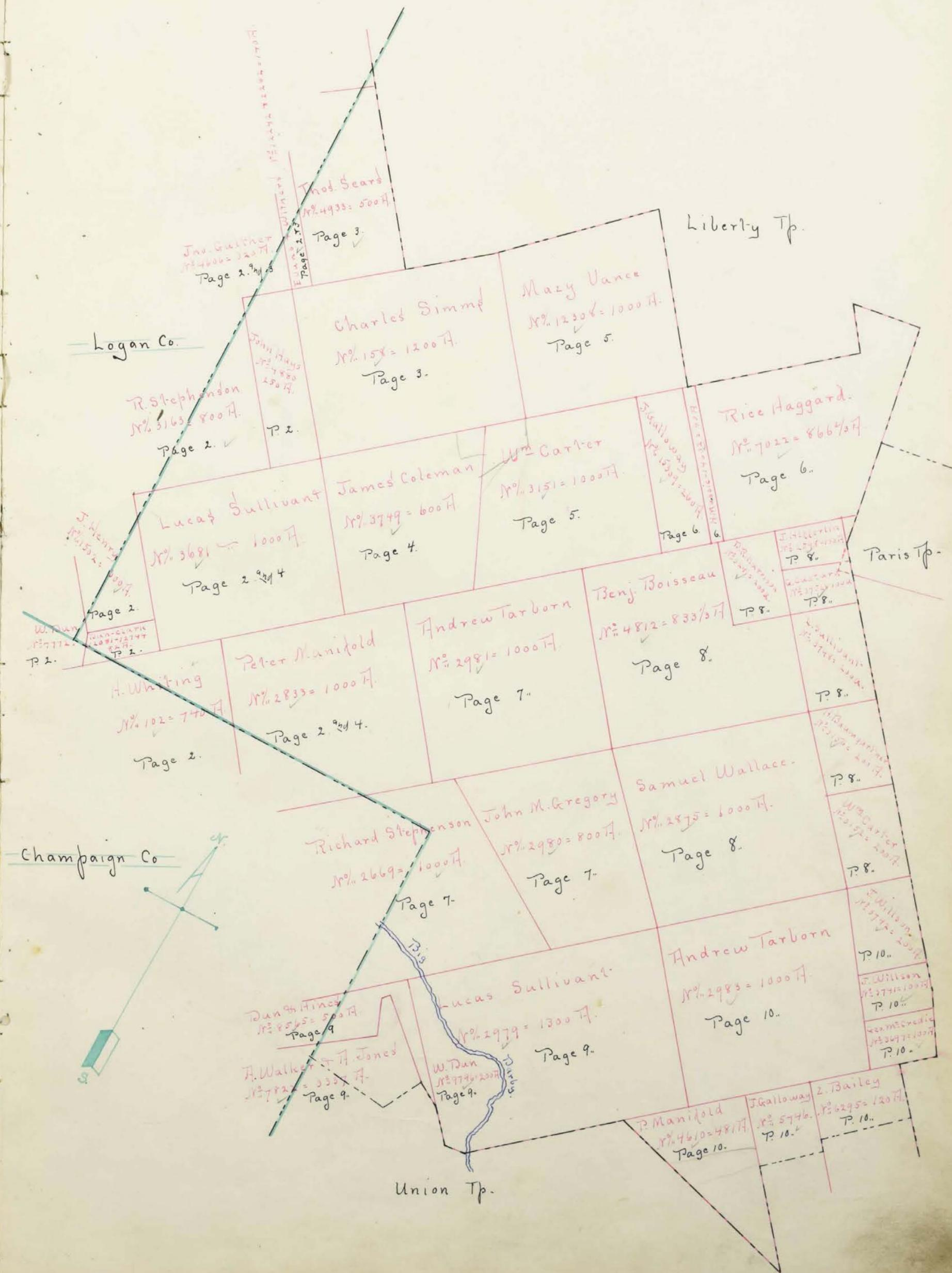
WE HEREBY CERTIFY, that the foregoing is a true Schedule of the Original Surveys, Quantities, Proprietors, and Water Courses, taken from the Official Records, in the offices of the Auditor and Surveyor of Union County, Ohio, in which are situate the Lands and Lots assessed for taxation in _____ Township, Union County, Ohio.

Survey. No.

1



SCALE, 80 POLES TO AN INCH.



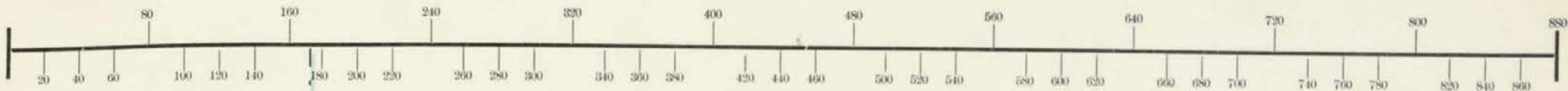
Logan Co.

Liberty Tp.

Paris Tp.

Champlain Co.

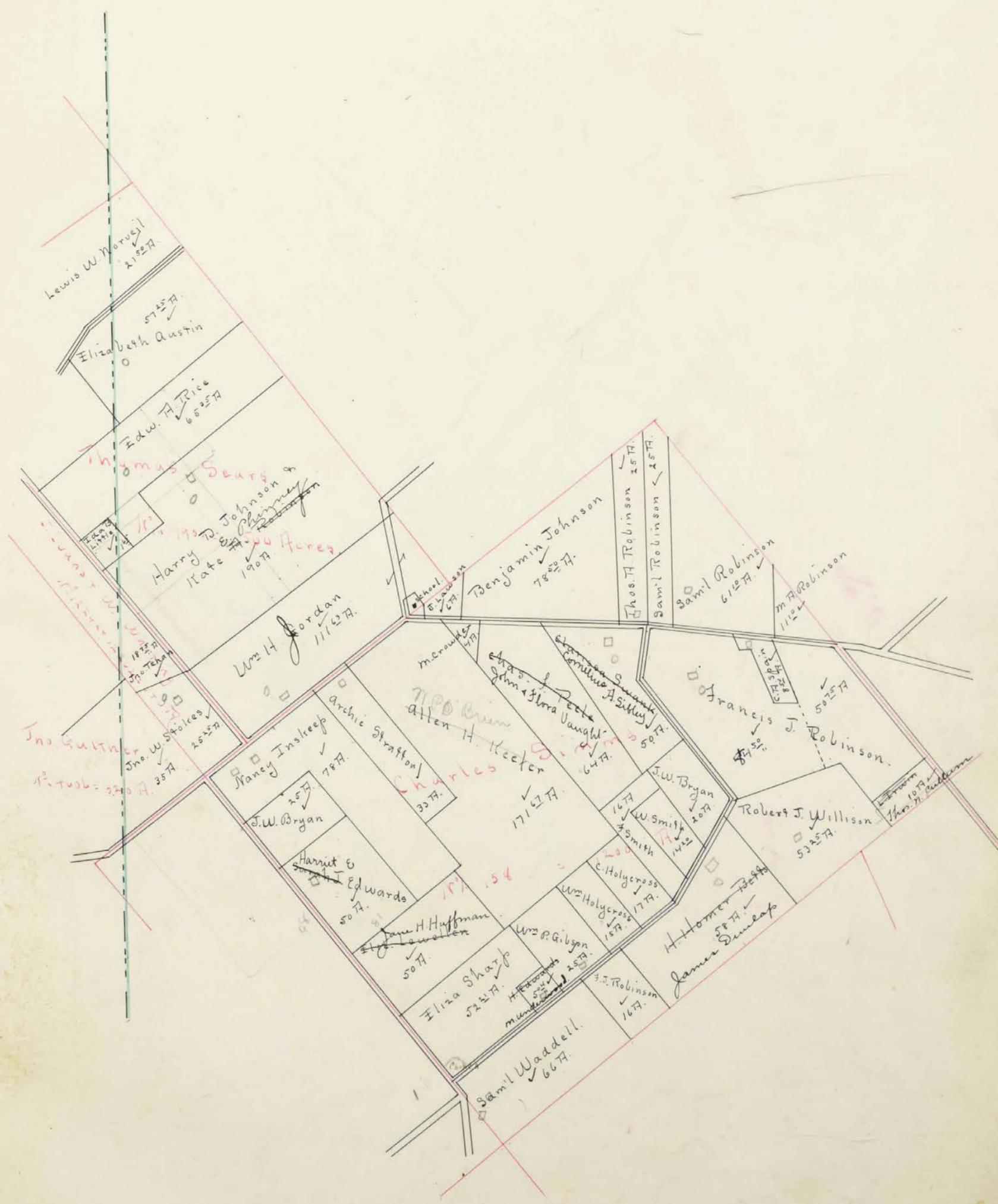
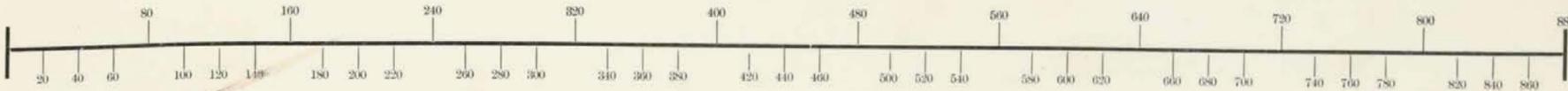
Union Tp.

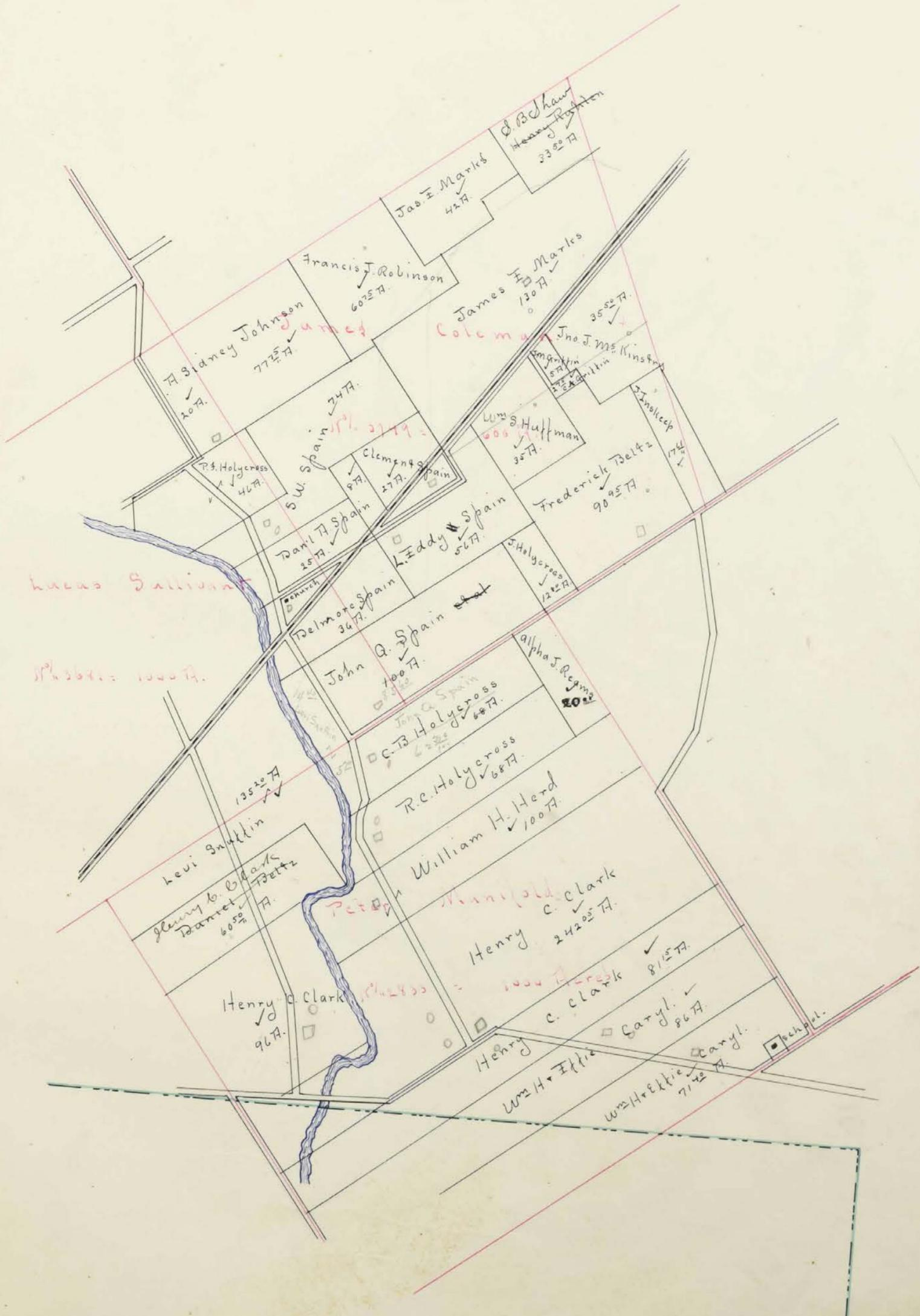




SCALE, 80 POLES TO AN INCH.



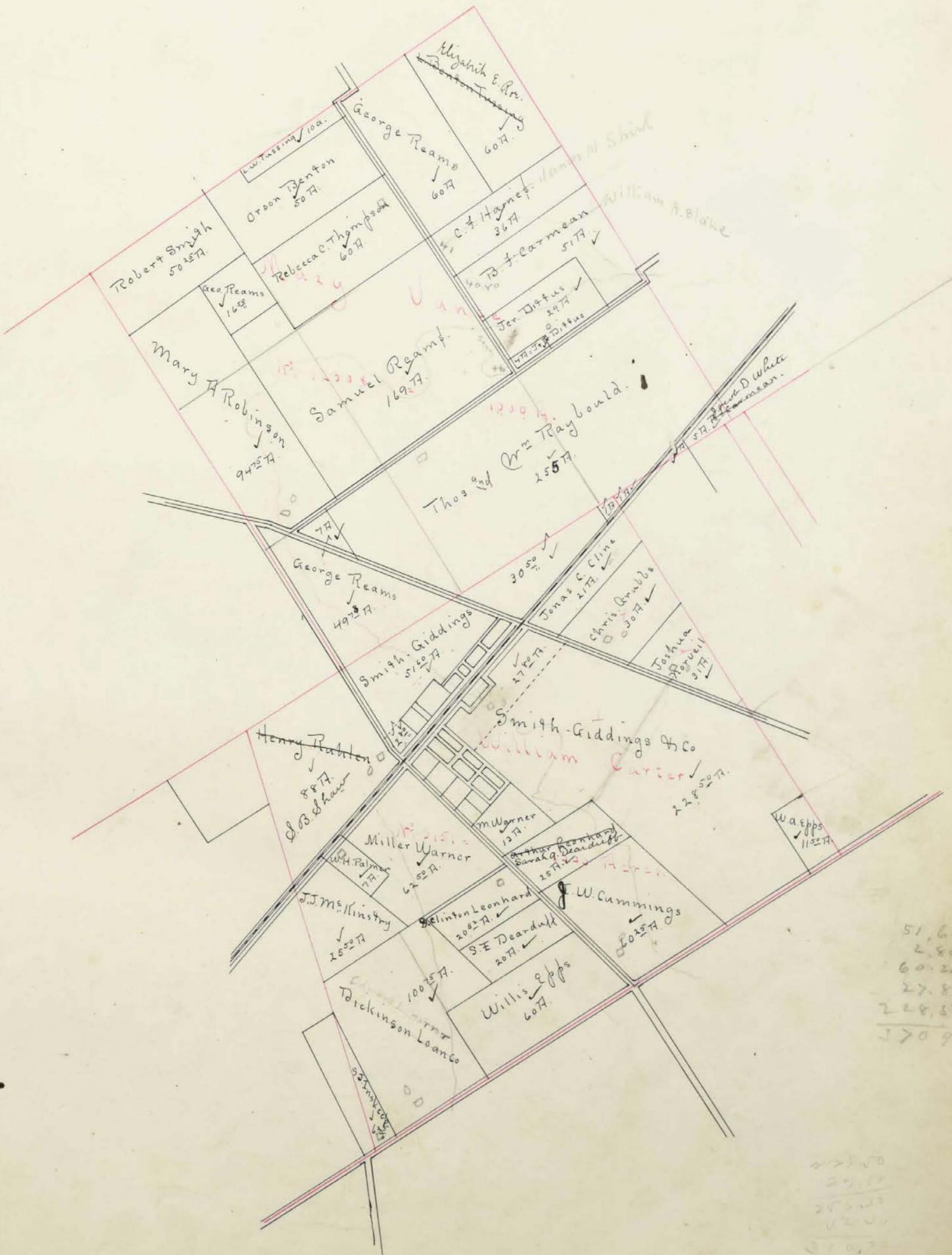
187







SCALE, 80 POLES TO AN INCH.



51.60
 2.80
 60.25
 27.80
 228.50
 370.95

51.60
 2.80
 60.25
 27.80
 228.50
 370.95




SCALE, 80 POLES TO AN INCH.

237
172

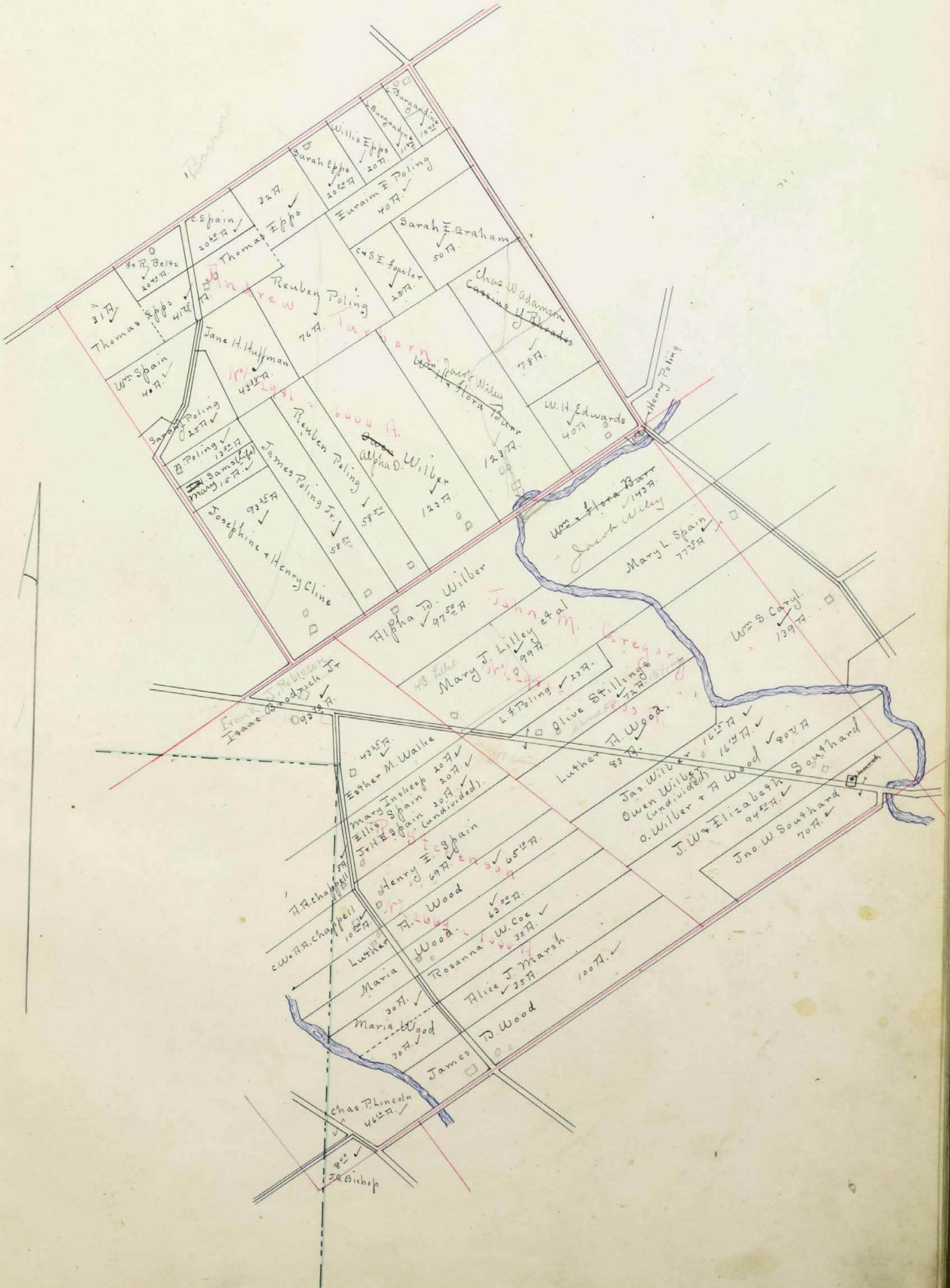


589.39
84.73
38.80
716.92

0/00



SCALE, 80 POLES TO AN INCH.



Barren

Tabor

Jun 7 1877

Spain 20 1/2 A.

Thomas Epps 4 1/2 A.

Reuben Poling 7 1/2 A.

Wm. Spain 4 1/2 A.

W.H. Edwards 4 1/2 A.

Henry Poling

Wm. Spain 7 1/2 A.

Wm. S. Caryl 13 1/2 A.

Wm. Spain 4 1/2 A.

James Poling Jr. 5 1/2 A.

Reuben Poling 5 1/2 A.

Alpha D. Wilber 12 1/2 A.

Wm. Spain 7 1/2 A.

Wm. Spain 7 1/2 A.

Wm. Spain 7 1/2 A.

Wm. Spain 7 1/2 A.

Wm. Spain 4 1/2 A.

James Poling Jr. 5 1/2 A.

Reuben Poling 5 1/2 A.

Alpha D. Wilber 12 1/2 A.

Wm. Spain 7 1/2 A.

Wm. Spain 7 1/2 A.

Wm. Spain 7 1/2 A.

Wm. Spain 7 1/2 A.

Wm. Spain 4 1/2 A.

James Poling Jr. 5 1/2 A.

Reuben Poling 5 1/2 A.

Alpha D. Wilber 12 1/2 A.

Wm. Spain 7 1/2 A.

Wm. Spain 7 1/2 A.

Wm. Spain 7 1/2 A.

Wm. Spain 7 1/2 A.

Wm. Spain 4 1/2 A.

James Poling Jr. 5 1/2 A.

Reuben Poling 5 1/2 A.

Alpha D. Wilber 12 1/2 A.

Wm. Spain 7 1/2 A.

Wm. Spain 7 1/2 A.

Wm. Spain 7 1/2 A.

Wm. Spain 7 1/2 A.

Wm. Spain 4 1/2 A.

James Poling Jr. 5 1/2 A.

Reuben Poling 5 1/2 A.

Alpha D. Wilber 12 1/2 A.

Wm. Spain 7 1/2 A.

Wm. Spain 7 1/2 A.

Wm. Spain 7 1/2 A.

Wm. Spain 7 1/2 A.

Wm. Spain 4 1/2 A.

James Poling Jr. 5 1/2 A.

Reuben Poling 5 1/2 A.

Alpha D. Wilber 12 1/2 A.

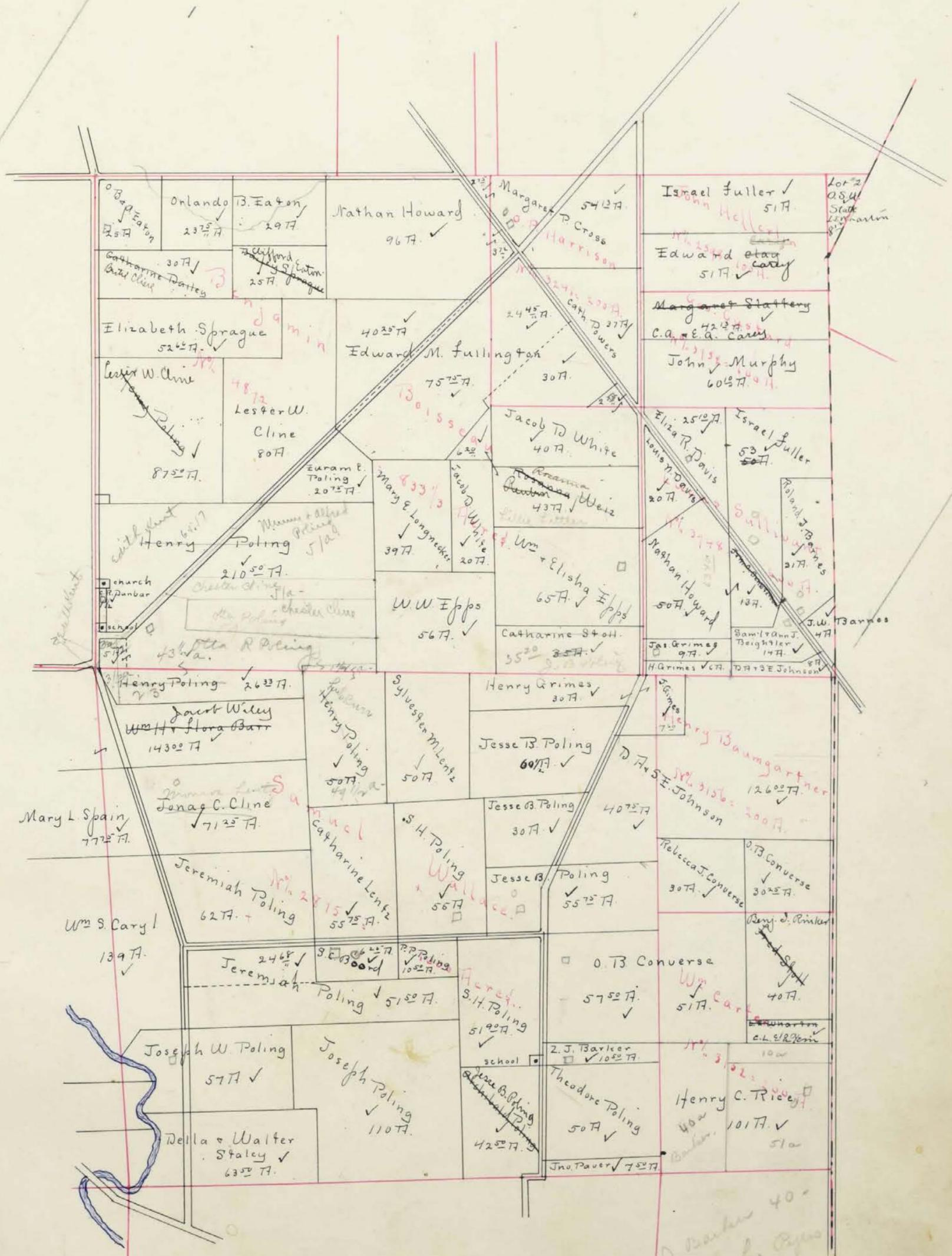
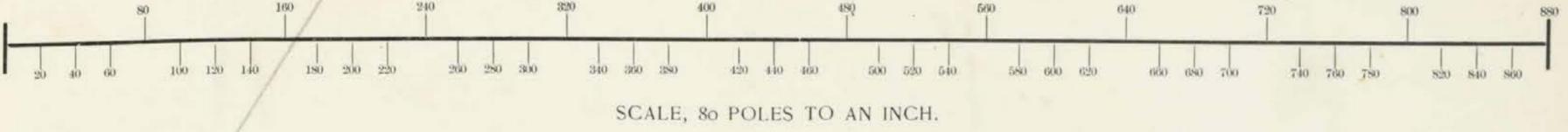
Wm. Spain 7 1/2 A.

Wm. Spain 7 1/2 A.

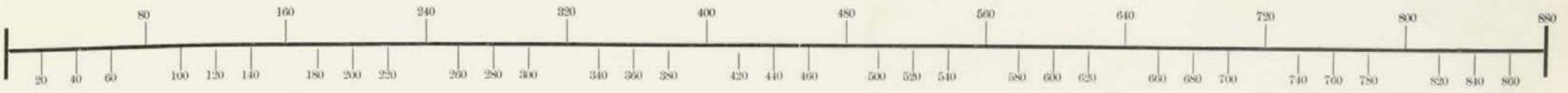
Wm. Spain 7 1/2 A.

Wm. Spain 7 1/2 A.

Survey. No. 2598: 3752=3241=3748=4812=2875=3150=3152-3156



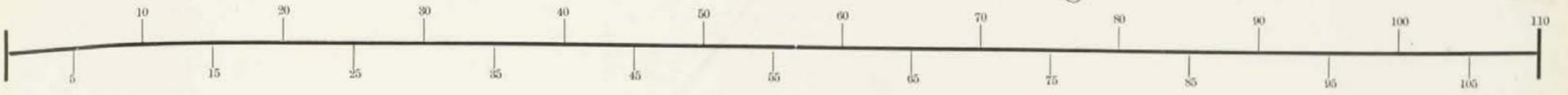
Handwritten notes at the bottom right:
 2 W. 3 D. Barker 40 -
 10 2 - 10
 51 - 10



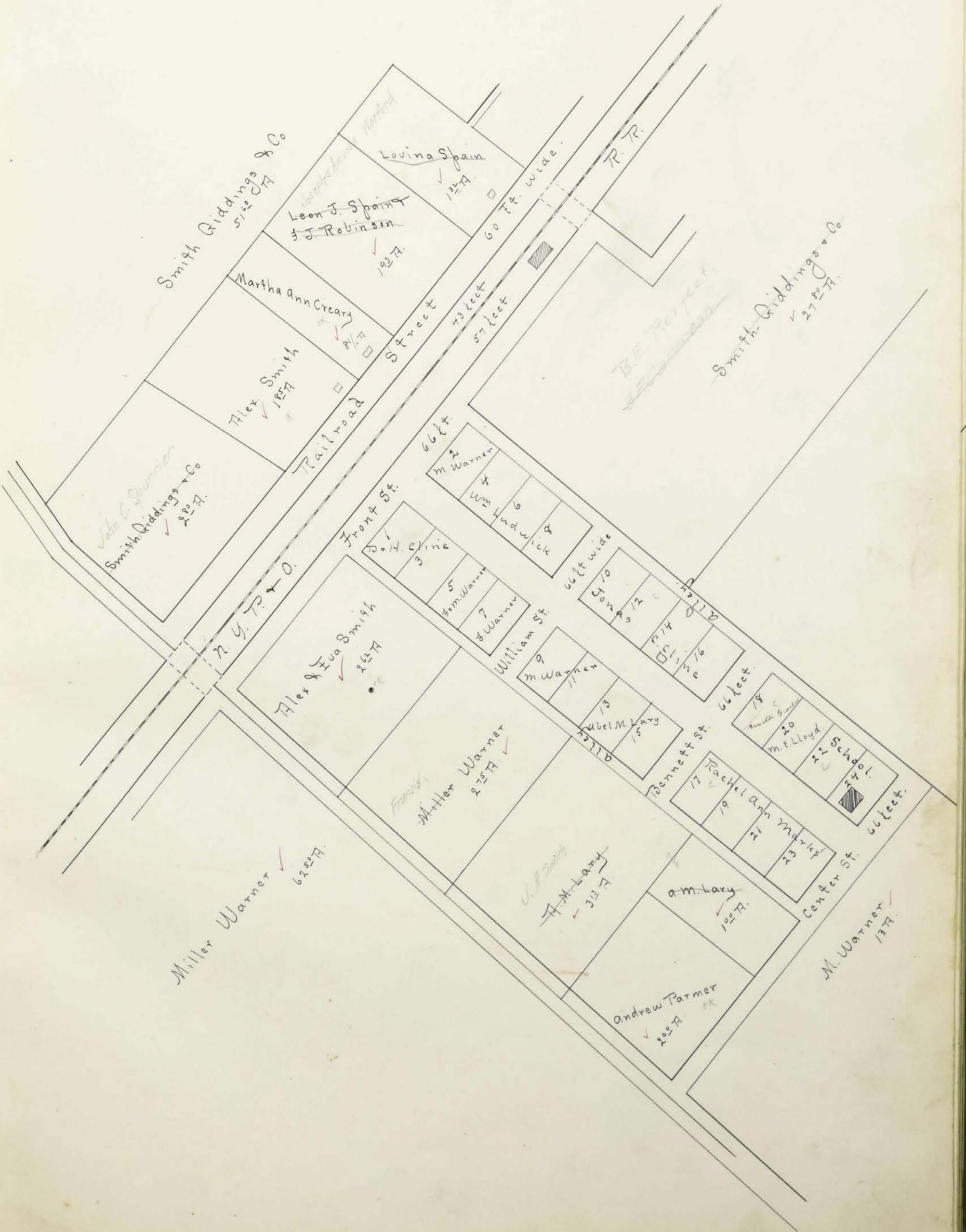
SCALE, 80 POLES TO AN INCH.



Town of Pottersburg



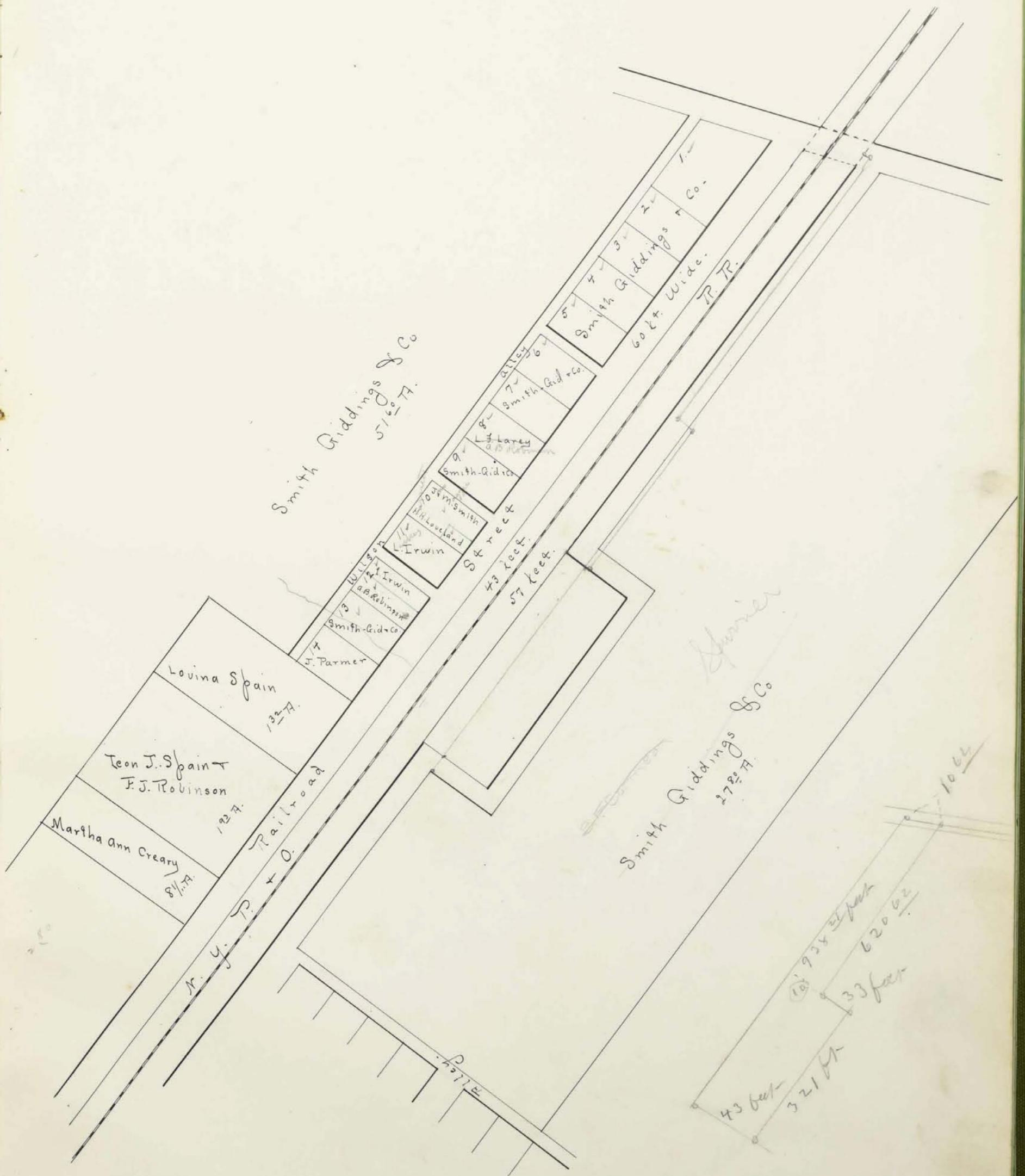
SCALE, 10 POLES TO AN INCH.



Town of - Pottersburg -



SCALE, 10 POLES TO AN INCH.



Spanier
 Smith Giddings & Co
 278 7/8

43 feet
 321 ft
 33 feet
 620 62
 10 938 2/3 feet
 10 64

In Whose Name Assessed.	No. of Entry.	Original Quantity.	Original Proprietor.	Unincorporated Towns.	Feet Front.	No. of Acres of Land Classified.																	
						Arable and Plow Land.		Meadow and Pasture Land.		Uncultivated and Wood Land.													
						Acres.	H.	Acres.	H.	Acres.	H.												
Asher John E.	3163	800	R. Stephenson		29 25																		
Asher Mary & Glen	3163	"	Do		15		5																
Austin Elizabeth	4933	500	T. Sears.		57 25																		
Barnes Rolan J.	3748	200	L. Dullivant		27																		
Barnes John W.	"	"	Do		4																		
Beightler Saml & Ami J.	"	"	Do		14																		
Brodrick Isaac Jr	2669	1000	R. Stephenson		53 70	20		20															
Beltz Daniel	2833	"	R. Mansford		44			14 50															
Same	102	740	H. Whiting		5 46			14															
Beltz Daniel Jr.	"	"	Do				5																
Beltz Frederick	3749	600	J. Coleman		70 95	8		12															
Beltz Fred & Rosina	2981	1000	R. Tarlton		10 40			10															
Bales Walter W.	3163	600	R. Stephenson		35			20 50															
Bales Emma A.	4880	250	J. Hayes.		20			10 20															
Same	3163	600	R. Stephenson		13																		
Barber Jodia J.	2875	1000	S. Mallace.		8 50			2															
Boord Samuel G.	2875	"	Do		14 25																		
Burgandine Culbert	2981	"	R. Tarlton		15 45																		
Babcock Elyse	3742	200	J. Wilson		9 45			8															
Barkope John G.	8565	500	Sam & Shires		79																		
Same	2669	1000	R. Stephenson		3			5															
Same	7822	3337	Walker & Jones.		47 50																		
Benton Orson	12308	1000	M. Vance		49			1															
Bryant John W.	158	1200	G. Sumner		23			2															
Same	"	"	Do		14			4															
Burgandine L.	2981	1000	R. Tarlton		11 84																		
Beltz A. Homer	158	1200	G. Sumner		54			4															
Burr Wm H. & Flora	2981	1000	R. Tarlton.		103			20															
Same	2975-2980	1800	Wallace & Gregory		118			25															

101 71 838 18020

Whole No. of Acres.	Value per Acre excluding Buildings.	Total Value of Lands, excluding Buildings.	Value of all Buildings.			Total Value of Lands and Buildings.	Amount Added or Deducted by Co. Board of Equalization.	Total Value as Equalized by Co. Board.	Amount Added or Deducted by State Board of Equalization.	Total Value as Equalized by State Board.	Page.	REMARKS.
			Houses.	Mills.	Other Buildings.							
			Acres.	H.	Dolls.							
29 25	30	8 75			8 75		880					✓
20	28	5 60		100	6 60		660					✓
57 25	14	9 15		100	10 15		1000					12
31	18	5 60	150	200	9 10		910					5
4	18	70			70		60					8
14	14	2 25	150		3 75		370					8
93 70	20	18 75	100	100	20 75		1970					90
60 50	29	1 75			1 75		1720					35
25 46	28	7 10	100	100	9 10		890					21
5	27	1 35			1 35		140					✓
90 95	14	14 55	250		17 05		1690					20
20 40	14	3 25		400	7 25		710					20
115 50	30	3 45	250	150	3 85		3790					75
30 20	17	5 10	300		8 10		810					5
13	30	3 90			3 90		370					20
10 50	15	1 40	100		2 40		260					3
16 25	15	2 45	200	150	5 35		590					10
15 45	14	2 15	125	100	4 40		430					15
17 63	15	2 25			2 25		250					12
79	32	25 30	150	400	30 80		3050					30
8	30	2 40			2 40		320					25
47 50	32	15 20			15 20		1490					30
50	13	6 50			6 50		640					8
25	13	3 25			3 25		320					7
20	14	2 80			2 80		270					15
11 84	14	1 65			1 65		160					4
58	14	8 15	125	100	10 40		1020					20
123	22	27 05	300	200	32 05		3190					20
143	20	28 60			28 60		2700					60

123538 402 25800 2300 2100 31200

AC Clark

James Dunlop

DESCRIPTION OF PROPERTY.

No. of Acres of Land Classified.

In Whose Name Assessed.	No. of Entry.	Original Quantity.	Original Proprietor.	Unincorporated Towns.	Feet Front.	No. of Acres of Land Classified.			Whole No. of Acres.	Value per Acre excluding Buildings.	Total Value of Lands, excluding Buildings.	Value of all Buildings.			Total Value of Lands and Buildings.	Amount Added or Deducted by Co. Board of Equalization.		Total Value as Equalized by Co. Board.	Amount Added or Deducted by State Board of Equalization.		Total Value as Equalized by State Board.	Page.	REMARKS.			
						Arable and Plow Land.	Meadow and Pasture Land.	Uncultivat'd and Wood Land.				Houses.	Mills.	Other Buildings.		Added Dollars.	Deducted Dollars.		Added Dollars.	Deducted Dollars.						
Clark Sheppard	12081-12744	82	Dun & Clark																							
Same	3681	1000	L. Sullivant																							
Same	1502	300	J. Denny																							
Clark Lester	3681	1000	L. Sullivant																							
Clark Henry C.	2833	"	P. Mansfield																							
Same	"	"	Do																							
Same	"	"	Do																							
Same	"	"	Do																							
Chandler Ella M.	2983	"	H. Easton																							
Cline Jonas C.	2875	"	J. Mallau																							
Same	15309	200	J. Galloway																							
Same	3651	1000	H. Carter																							
Clark Sheppard	7772	1000	H. Dun																							
Converse C. B.	3156	200	H. Buntingarter																							
Same	3152	"	H. Carter																							
Same	2875	1000	J. Mallau																							
Coe Mary	2979	1300	L. Sullivant																							
Coe Philip	"	"	Do																							
Same	8586-9196	700	Dun & Cline																							
Coe Rosanna W.	2669	1000	R. Stephenson																							
Crowder Mahala	158	200	C. Linnus																							
Cary Edward	2598	100	J. Hopperline																							
Converse Rebecca J.	3156	200	H. Buntingarter																							
Cody Patrick	3681	1000	L. Sullivant																							
Caryl Wm. H. & Effie	2833	"	P. Mansfield																							
Same	"	"	Do																							
Caryl Wm. S.	2980-2875	1000	Wallau Gregory																							
Cougill John B.	4880	800	J. Hayes																							
Cougill Emma	3163	800	R. Stephenson																							
Corbet John	7772	1000	H. Dun																							
Crany Martha Ann	3151	1000	H. Carter	Potter																						
Cummings J. W.	"	"	Do																							
Cross Margaret P.	4812	833 1/3	B. Bossian																							
Same	3241	200	H. R. Harrison																							
Chappell Alice Ann	2669	1000	R. Stephenson																							
Chappell Char W. & Alice Ann	"	"	Do																							
Connolly Edward	5746	360	J. Galloway																							
Connolly George W.	"	"	Do																							
Same	6295	120	Bailey & Cropper																							
Same	"	"	Do																							
Connolly John	6295	"	Do																							
Cline Josephine & Henry	2981	1000	H. Easton																							
Cline Lester W.	4812	833 1/3	B. Bossian																							
Carmean B. F.	12308	1000	M. Vance																							
Same	"	"	Do																							
Same	12309	260	J. Galloway																							
Com. Mut. Life Ins. Co. (tax)	1502	300	J. Denny																							
Chappell Wm. E.	102	740	H. Whiting																							

1676 8041 455 603 78 26 84 33 955 551 05 4200 2 425 41 730

X

DESCRIPTION OF PROPERTY.

No. of Acres of Land Classified.

Arable and Plow Land.	Meadow and Pasture Land.	Uncultivat'd and Wood Land.
-----------------------	--------------------------	-----------------------------

Whole No. of Acres.	Value per Acre excluding Buildings.	Total Value of Lands, excluding Buildings.	Value of all Buildings.			Total Value of Lands and Buildings.	Amount Added or Deducted by Co. Board of Equalization.		Total Value as Equalized by Co. Bd. of Equalization.	Amount Added or Deducted by State Board of Equalization.		Total Value as Equalized by State Board.	Page.	REMARKS.
			Houses.	Mills.	Other Buildings.		Added Dollars.	Deducted Dollars.		Added Dollars.	Deducted Dollars.			

In Whose Name Assessed.	No. of Entry.	Original Quantity.	Original Proprietor.	Unincorporated Towns.	Feet Front.	Acres.	H.	Acres.	H.	Acres.	H.	Acres.	H.	Acres.	H.	Dolls.	Cts.	Dollars.	Dollars.	Dollars.	Dollars.	Dollars.	Added Dollars.	Deducted Dollars.	Dollars.	Dollars.	Dollars.	Page.	REMARKS.											
Daily Catharine	4812	833 1/3	B. Bouscain			24										30	12	360								360			6											
Dunbar Charles A.	4812	"	Do	Allen Cr.	334	1	50									1	50	16	28	100					125															
Davis Nannie B.	2983	1000	T. Tarborn			70	25	10								100	25	16	1605						1605															
Davis W. S.	4610	481	P. Mansfield			50										122	50	16	1960			100			2060					32										
Davis Joseph	"	"	Do													35	75	15	535						535					15										
Davis Eliza P.	3748	200	L. Sullivant			25	10									25	10	16	400	100					500					30										
Davis Louis N.	"	"	Do			20										20		16	320						320					30										
Dittus Jeremiah	12308	1000	M. Vance			29										29		16	465			100			565						8									
Dittus Jeremiah & A.	"	"	Do			4										4		16	65						65						8									
Dickinson Loan Co. The	3151	"	D. Barber			90	75									100	75	15	1510	100					1760						15									
Dearduff Sarah C.	"	"	Do			18										20		16	320						320						7									
Edwards W. H.	2981	1000	T. Tarborn	Allen Cr.		35										40		17	680	150		100			830						28									
Edwards Sarah J.	158	1200	E. Simms			42										50		14	700	150					850						15									
Edwards Mattie	"	"	Do			5	14									5	14	14	70	100					170						4									
Eaton Orlando B.	4812	833 1/3	B. Bouscain			28										28		15	435						435						12									
Same	"	"	Do			19	75									23	75	14	330						330						7									
Epps Thomas	2981	1000	T. Tarborn			31										31		15	465						465						10									
Same	"	"	Do			41	75									41	75	15	625	150		100			875						15									
Same	"	"	Do			10	15									32		13	415						415						12									
Epps Wm & Eliza	4812	833 1/3	B. Bouscain			39	20									65		15	975	150					1125						15									
Epps W. W.	"	"	Do			38	14									56		15	840						840							15								
Epps W. A.	3151	1000	D. Barber			11	50									11	50	15	175						175						4									
Epps Willis	"	"	Do			52										60		17	1020						1020						35									
Same	2981	"	T. Tarborn			20										20		15	300						300						8									
Eaton O. B. & A.	4812	833 1/3	B. Bouscain			25										25		14	350	100					450						18									
Epps Sarah C.	2981	1000	T. Tarborn			16	50									20	50	18	370	150					520						9									
Fullington E. W.	4812	833 1/3	B. Bouscain					10	25	30						40	25	14	565						565						20									
Same	"	"	Do					75	75							75	75	13	985						985						22									
Same	3241	200	C. R. Harrison					24	45							24	45	14	340						340						15									
Same	3241-4812	1033 1/3	Harrison Bouscain			10	10	10								31		13	380						380						9									
Fuller Israel	2598	100	J. Hofferlein			42										51		15	765						765						8									
Same	3748	200	L. Sullivant			36										50		17	850	100		100			1050						12									
Finley James C.	4610	481	P. Mansfield			62	88									68	88	17	1170						1170						20									
Fowler Chas. & Sarah C.	2981	1000	T. Tarborn			25										25		13	325						325						15									
Fullington Walter C.	9796-2979	1500	Dun & Sullivant			250	25	30	53							305	52	25	7640	800					400	8840					50									
Same	2979	1300	L. Sullivant			45	15									57	13	26	1485	100					150	1735					50									
												121	765	20	445	305	77													1727	37	565	29830	2250	1200	35280				

Value of Land

75.6180 Fullington & L. Sullivant 31.50 R. Jones 7 1/2 Core & Cedar

X

Assessment of Real Property in *Allen* Township,

Union County, Ohio, for the Year 1900.

In Whose Name Assessed.	No. of Entry.	Original Quantity.	Original Proprietor.	Unincorporated Towns.	Feet Front.	No. of Acres of Land Classified.						Whole No. of Acres.	Value per Acre excluding Buildings.	Total Value of Lands, excluding Buildings.	Value of all Buildings.			Total Value of Lands and Buildings.	Amount Added or Deducted by Co. Board of Equalization.		Total Value as Equalized by Co. Board.	Amount Added or Deducted by State Board of Equalization.		Total Value as Equalized by State Board.	Page.	REMARKS.									
						Arable and Plow Land.		Meadow and Pasture Land.		Uncultivated and Wood Land.					Houses.	Mills.	Other Buildings.		Added Dollars.	Deducted Dollars.		Added Dollars.	Deducted Dollars.												
						Acres.	H.	Acres.	H.	Acres.	H.																Acres.	H.							
Graham Matilda A.	102	7.70	H. Whiting			43	22					23	22	30	1295	200		200	1495			1700		✓											
Griswold B. B. B.	2919	1300	L. Sullivant			75	75					100	75	21	2915	125		100	2340			2370		60											
Same	2983	1000	R. Farborn			26		25				57		17	845				845			820		50											
Griswold Cynthia A.	4610	4.81	P. Mainfold			16		32	50	25		73	50	16	1175				1175			1140		40											
Griffin Charles R.	3749	600	J. Coleman			2	75					2	75	14	40				40			40		✓											
Griffin Jackson & Nancy	"	"	Do			5						5		14	70				70			70		4											
Grimes Henry	3748	200	L. Sullivant			6						6		18	110				110			110		4											
Same	2875	1000	S. Wallace			22						30		18	540				540			530		15											
Grimes James	3748	200	L. Sullivant			9						9		18	160	100			260			260		4											
Same	3156		R. Bumgarther			7	60					7	60	18	135				135			140		✓											
Gibson Wm. P.	158	1200	C. Dennis			25						25		14	350	100			450			440		7											
Graham Sarah C.	2981	1000	R. Farborn			115				5		50		17	850				850			870		15											
Grubbs Christopher	15309	200	J. Galloway			30			12			42		16	672				672			670		✓											
Same	3151	1000	W. Carter			30						30		16	480	100	100		680			670		12											
Holycross Elias W.	2981	1000	R. Farborn			10						10		14	140				140			140		✓	Rebecca Pelling										
Holycross Albert	102	7.70	H. Whiting			4	20					4	20	28	120				120			120		✓											
Holycross Wm. H.	"	"	Do			18	30		12			30	30	27	820				820			820		✓											
Holycross Charles	158	1200	C. Dennis			17						17		14	240				240			240		4											
Holycross William	"	"	Do			15						15		14	210				210			210		4											
Holycross G. B.	2833	1000	P. Mainfold			50			18			68		19	1290	100	100		1490			1440		50											
Holycross Robert C.	"	"	Do			50			18			68		19	1290	100	100		1490			1470		25											
Holycross Piersen F.	3681-3749	1600	Sullivant-Coleman			46						46		18	890	125	100		1055			1020		35											
Holycross Jacob	3749	600	J. Coleman			6	80					12	80	14	180	100			280			280		4											
Holycross Dexter H.	4610	4.81	P. Mainfold			67						67		17	10				10			10		✓											
Huffman Wm. S.	3749	600	J. Coleman			32			3			35		14	490				490			480		12											
Howard Nathan	9796	200	C. Dennis			19		84	19			19	19	28	2320	800	300		4020			3980		55	142 In Case Howard										
Same	"	"	Do									37	88	28	1060				1060			1030		35											
Same	7822-8565	3837	R. Walker			80		34	75			114	75	28	5525	200	500		4025			4000		25											
Same	8565	500	Dunn & Harris			1		2	50			3	50	10	55				55			40		25	part land										
Same	3748	200	L. Sullivant			40		10				50		16	800				800			770		20											
Same	4812	833 1/3	B. Rossian			88		8				96		14	1345				1345			1330		20											
Same	3241	200	C. R. Harmer			3	72					3	72	14	50				50			50		✓											
Howard Nathan & Bone	2979	1300	L. Sullivant			79		60				79		17	2365	100	100		2565			2550		18											
Howard Bone	"	"	Do			25	10	7	00			32	10	29	950	100			1050			1010		20											
Same	"	"	Do			30	50					30	50	25	785				785			750		16											
Same	8565-9796	700	Dunn & Harris			30		41	50			71	50	24	1716				1716			1660		60											
Herd Wm. H.	2833	1000	P. Mainfold			75			25			100		19	1900	300			2200			2180		20											
Hollingsworth M. J.	3681	"	L. Sullivant			53		28	38			81	38	26	2115	225	100		2440			2420		22											
Higgins Sarah A.	7022	866 2/3	R. Haggard			18			14	75		32	23	16	525				525			510		11											
Haines C. F.	12308	1000	M. Vance			26			10			36		13	468				468			460		6											
Huffman Jane H.	2980-2981	1800	Wallace Gregory			33	58		10			43	38	15	850				850			650		5											
						483275164226978						176942788						35444 2785						1700 35920											

In Whose Name Assessed.	No. of Entry.	Original Quantity.	Original Proprietor.	Unincorporated Towns.	Feet Front.	No. of Acres of Land Classified.						Whole No. of Acres.	Value per Acre excluding Buildings.	Total Value of Lands, excluding Buildings.	Value of all Buildings.			Total Value of Lands and Buildings.	Amount Added or Deducted by Co. Board of Equalization.		Total Value as Equalized by Co. Board.	Amount Added or Deducted by State Board of Equalization.		Total Value as Equalized by State Board.	Page.	REMARKS.															
						Arable and Plow Land.		Meadow and Pasture Land.		Uncultivat'd and Wood Land.					Houses.	Mills.	Other Buildings.		Added Dollars.	Deducted Dollars.		Added Dollars.	Deducted Dollars.																		
						Acres.	H.	Acres.	H.	Acres.	H.																														
✓ Inskeep Samantha J.	3151	1000	J. Carter			6	25					6	25	14	85	200		285					4																		
✓ Inskeep Hiram	3681	"	L. Sullivant			42	50	8		5		53	50	30	1805	125	100	1830						60																	
✓ Inskeep Nancy	158	1200	C. Simms			58		5		15		78		13	1015	200		1215					22	392 (m 47) / same again																	
✓ Inskeep James	3749	600	J. Coleman			17	41					17	61	18	280			280						4																	
✓ Inskeep Margaret	2669	1000	R. Stephenson			8				11		20		20	400			400						5																	
✓ Inskeep Lachry	158	1200	C. Simms			10						10		14	140			140						4	J. N. Callum																
✓ Johnson A. Sidney	3749	600	J. Coleman			50				2775		77	75	14	1090			1090						14																	
✓ Same	3681	1000	L. Sullivant			20						20		14	280	100		380						14																	
✓ Johnson Benjamin	158	1200	C. Simms			58	50			20		78	50	14	1110			1100						18																	
✓ Johnson Harry D. & Kate A. Johnson	4933	500	T. Sears			175		15				190		20	3800	150	200	4150						20																	
✓ Johnson D. A. & S. C.	3156	200	H. Baumgartner			108		8		10		126		17	2140	200	150	2490						25																	
✓ Same	3748	200	L. Sullivant			8						8		15	120			120						4																	
✓ Same	2875	500	J. Wallace			28	75			12		40	75	18	650			650						20																	
✓ Jordan Wm. H.	4933	500	T. Sears			71	63	20		20		111	63	15	1875	150	100	1925						60																	
✓ Knotts H. B. & M.	2979	1300	L. Sullivant			40		10		12		62		18	990	200	125	1315						10																	
✓ Kennedy Caroline	6295	1200	Bailey Cropper			19				8		25		15	375		100	475						10																	
✓ Kennedy Wm. R.	"	"	Do			26				7 75		27	75	15	415			475						10	for Moody																
✓ Keifer Allen H.	158	1200	C. Simms			141	67			30		171	67	14	2405			2405						15																	
✓ Kline Charles	3742	200	J. Williams			20	50			4		24	50	15	345	100		445						15	C. R. Powers.																
✓ Leonard D. Clinton	3151	1000	J. Carter			20	52					20	52	18	325	100		425						7																	
✓ Leonard Arthur	"	"	Do			25						25		15	375			375						12																	
✓ Lacey A. M.	"	"	Do			1						1		18	18			18						3																	
✓ Same	"	"	Do			3	13					3	13	18	55			55						3																	
✓ Lertz Catharine	2875	"	J. Wallace			55	75					55	75	15	985			985						10																	
✓ Lincoln Marcia	2979	1300	L. Sullivant			118	75			12		128	73	28	3735	100	100	3935						45																	
✓ Lincoln Chas. P.	2669	1000	R. Stephenson			42	18			4		46	16	30	1385			1385						60																	
✓ Lawson Joseph	158	1200	C. Simms			6						6		15	90			90						4																	
✓ Lurville Phary S.	12081-12144	52	Swane Clark			15	50					15	50	30	475	150	100	725						12																	
✓ Liley Mary J. et al	2980	800	J. M. Gregory			68		15		15		99		19	1880	150	150	2180						5																	
✓ Little Ida Belle	4933	500	T. Sears			1	65					1	65	15	25			25						15																	
✓ Lovell Elizabeth H.	158	1200	C. Simms			35				15		50		13	650			650						9																	
✓ Longnecker Mary E.	4812	833 1/3	B. Bonseau			31				8		39	00	13	505			505						12																	
✓ Lertz Sylvester M.	2875	1000	J. Wallace					25		25		50		13	650			650						12																	
						128 25 104						25 25						16 90 75 66						299 33 19 26						11 25 32 98 3											

Value of Land

Value of Buildings

Value of Total

Value of Equalized

Value of State Board

for Moody

C. R. Powers.

X

In Whose Name Assessed.	No. of Entry.	Original Quantity.	Original Proprietor.	Unincorporated Towns.	Feet Front.	No. of Acres of Land Classified.						Whole No. of Acres.	Value per Acre excluding Buildings.				Value of all Buildings.			Total Value of Lands and Buildings.	Amount Added or Deducted by Co. Board of Equalization.		Total Value as Equalized by Co. Board.	Amount Added or Deducted by State Board of Equalization.		Total Value as Equalized by State Board.	Page	REMARKS.
						Arable and Plow Land.		Meadow and Pasture Land.		Uncultivat'd and Wood Land.			Dollars.	Cts.	Dollars.	Dollars.	Dollars.	Dollars.	Dollars.		Dollars.	Dollars.		Dollars.				
						Acres.	H.	Acres.	H.	Acres.	H.														Acres.			
W. Ministry John J.	3151	1000	J. Carter			20	50					8	25	50	14	3	40	340			350	✓		6				
Same	3749	600	J. Coleman			35	50						35	50	14	5	00	500			490	✓		15				
Marsh Stanton	4610	481	C. Mansfield			60						30	90	18	16	20	400	150	2170			2150	✓		25			
Marsh Alice J.	2669	1000	R. Stephenson			21	10					40	35	27	9	45			945			940	✓		10			
Murphy John	3752	1000	S. Ballard			40	10					20	60	10	14	8	40			840			830	✓		8		
Marsh James E.	3749	600	J. Coleman			105						25	130	14	2	080	125		2205			2210	✓		✓			
Same	"	"	Do			37						5	42	15	8	30			430			630	✓		✓			
Magill Cornelius	2979	1300	L. Sullivan			11	50						11	50	19	2	20	100	100	420			410	✓		10		
Norvil Joshua	3151	1000	R. Carter			31							31	16	4	95	200	150	845			800	✓		18			
Same	12308	"	M. Vance			1							1	12	12				12			10	✓		✓			
Same	15309	260	J. Halloway			30						18	49	12	5	85			585			590	✓		✓			
Same	"	"	Do			4	60						4	60	15	7	0		70			70	✓		✓			
Norvil Lewis W.	4933	500	E. Dean			21	50						21	50	14	3	45			345			330	✓		12		
Nash Elizabeth P.	3742	200	J. Wilson			40	50					15	75	50	15	1	50	250	200	1580			1550	✓		35		
Poling Euran E.	4812	800 1/2	B. Brasian			20	75						20	75	15	3	10			310			300	✓		15		
Same	2981	1000	T. Tarton			40							40	14	6	40			640			630	✓		8			
Powers Catharine	3241	200	A. R. Harrison			19	18						37	15	5	55			555			500	✓		40			
Powers Chas. A.	2983	1000	T. Tarton			42	25	12				8	62	25	19	1	180	100	100	1380			1360	✓		20		
Palmer W. H.	5151	1000	R. Carter			7							7	14	1	15	100		215			210	✓		4			
Panner Andrew	"	"	Do			2							2	20	4	0			40			40	✓		✓			
Paver John	3697	"	S. M. Bredie			9	0	50	10			10	11	0	50	17	1	80	1880			1880	✓		25			
Same	3741	100	J. Wilson			82						30	112	15	1	80			1680			1670	✓		✓			
Same	3742	200	Do			40							40	14	6	40			640			640	✓		✓			
Same	2983	1000	T. Tarton			116	40						156	14	2	45	200	100	2735			2740	✓		60			
Same	"	"	Do			33						50	83	15	1	45			1245			1230	✓		12			
Same	2875	"	L. Wallau			7	50						7	50	15	1	10			110			110	✓		3		
Poling Archibald	"	"	Do			32	40					10	32	50	14	5	95			595			580	✓		15	Jesse B. Poling	
Poling Jesse B.	"	"	Do			35	75					20	55	75	15	8	95	100	200	1135			1120	✓		20		
Same	"	"	Do			30	50	15				15	60	50	14	9	70			970			960	✓		12	Com. with 3000. 2000	
Poling Joseph W.	"	"	Do			38						18	57	18	1	025	150			1175			1150	✓		28		
Poling S. H.	"	"	Do			55							55	14	8	80	100			980			970	✓		12		
Same	"	"	Do			28						23	51	80	15	7	80			780			760	✓		23		
Poling P. P.	"	"	Do			10	50						10	50	15	1	55			185			150	✓		8		

Value of land

Jesse B. Poling

X

Assessment of Real Property in *Allen* Township,

Union County, Ohio, for the Year 1900.

In Whose Name Assessed.	No. of Entry.	Original Quantity.	Original Proprietor.	Unincorporated Towns.	Feet Front.	No. of Acres of Land Classified.						Whole No. of Acres.	Value per Acre excluding Buildings.		Total Value of Lands, excluding Buildings.			Value of all Buildings.			Total Value of Lands and Buildings.	Amount Added or Deducted by Co. Board of Equalization.		Total Value as Equalized by Co. Board.	Amount Added or Deducted by State Board of Equalization.		Total Value as Equalized by State Board.	Page.	REMARKS.
						Arable and Plow Land.		Meadow and Pasture Land.		Uncultivat'd and Wood Land.			Dollars.	Cts.	Dollars.	Dollars.	Dollars.	Dollars.	Dollars.	Dollars.		Dollars.	Dollars.		Dollars.				
						Acres.	H.	Acres.	H.	Acres.	H.															Acres.			
Poling Lawrence F.	2980	800	J. M. Gregory			12		11				23	18	415				415								5			
Poling Chas. F.	158	1200	C. Simms			50						64	13	835				835								7	Just Flora Vought.		
Poling Jeremiah	2875	1000	S. Wallace			37	50	7				57	50	20	1030				1030							8			
Same	"	"	Do			31						62	16	996				990								30			
Same	"	"	Do			24	68					24	68	16	395				395							24			
Same	2983	"	F. Tarborn			32	50					67	50	16	1080	150		100	1330							40			
Poling Joseph	2875	"	S. Wallace			55						110	16	1766				1766											
Same	2983	"	F. Tarborn			35		5				48	17	815	150		200	1165								18			
Poling James Jr.	2981	"	Do			42	50					68	50	20	1170	150			1320							10			
Poling Reuben	"	"	Do			58						76	14	1065				1065											
Poling Reuben	"	"	Do			33	50					58	50	20	1170	200			1370							18			
Poling Nathan	"	"	Do			13	50					13	50	17	230	100			330							5			
Poling Sarah J.	2981	"	Do			25						25	16	375				375								33			
Poling Crescentia	7022	866 2/3	R. Haggard			120	75	50		35		205	75	16	3290				3290							44			
Poling Henry	2875	1000	S. Wallace			50						50	17	850				850											
Same	"	"	Do	Allen Co.		26	38					26	33	18	475				475										
Same	2980	500	J. M. Gregory			1	60					1	50	20	30	200	150		380							5			
Same	4812	833 1/3	B. B. Bissell			5						5	18	90				90								5			
Same	"	"	Do			60						87	50	15	1310				1310							18	Inclue		
Same	"	"	Do			140	50	20		50		210	50	18	3790	150			3940							75			
Poling Jesse B.	2875	1000	S. Wallace			28		2				30	16	480				480								12	Com. with 60% funding		
Poling Theodore	"	"	Do			38						50	15	750				750								12			
Price C. C.	4880	250	J. Hays			71	80					141	80	14	1985			200	2185							40	Shed & Grain		
Robinson Thomas	158	200	C. Simms			17						25	15	375	125			500								4			
Robinson Samuel	"	"	Do			17						35	15	375				375								4			
Same	"	"	Do			35	10	16		10		61	10	15	515	200		1115								14			
Robinson Francis J.	"	"	Do			16						16	15	240				240								7			
Same	"	"	Do			54	50			30		84	50	15	1120	250	150	1520								35	Chg. as 70% error corrected		
Same	"	"	Do			47	75			3		50	75	16	810			810								28			
Same	3749	600	J. Coleman					50	75	10		60	75	10	805			805									1		
Robinson Mary A.	158	1200	C. Simms			11	10					11	10	15	165				165							8			
Same	12308	1000	M. Nance			54	25			40		94	25	15	1420	100	100	1620								15			
Reams Samuel	"	"	Do			119				50		169		13	2197				2197							43			
Reams Alpha J.	2833	"	P. Mansfield			17				5		20		14	280				280							5			
Reams George	12308	1000	M. Nance			40				20		60		14	840				840							20			
Same	"	"	Do			16	50					16	50	15	247				247										
Same	"	"	Do			7						7		14	100				100							12			
Same	"	"	Do			44	78			5		49	73	16	795				795							58			
Rehler Henry	3151	"	W. Barber			88						88		14	1235	150		125	1510							15	J. B. Shaw		
Same	3749	600	J. Coleman			27	50			6		33	50	14	470				470										
Reid Delta	2979	1300	P. Sullivant			66	40					66	40	31	2055				2055							90			
Rice Edward A.	4933	500	T. Seare			65	35					65	35	16	1045			150	1195										
Same	"	"	Do			16	50					16	50	15	247				247										
Same	"	"	Do			7						7		14	100				100								12		
Same	"	"	Do			44	78			5		49	73	16	795				795							58			
Rushen Henry	3151	"	W. Barber			88						88		14	1235	150		125	1510							15	J. B. Shaw		
Same	3749	600	J. Coleman			27	50			6		33	50	14	470				470										
Rice Delta	2979	1300	P. Sullivant			66	40					66	40	31	2055				2055							90			
Rice Edward A.	4933	500	T. Seare			65	35					65	35	16	1045			150	1195										
Rice Henry C.	5152	200	W. Barber			87		4		30		101		15	1515	100	100	1715								15			
Rhoades Cassius J.	2981	1000	F. Tarborn			84				12		78		16	1250				1250							30	To C. W. Hanson		

1807 74 165 75 630 60

2663 99

42434 2025

1275 45734

X

DESCRIPTION OF PROPERTY.

No. of Acres of Land Classified.
Arable and Plow Land. Meadow and Pasture Land. Uncultivat'd and Wood Land.

Whole No. of Acres. Value per Acre excluding Buildings. Total Value of Lands, excluding Buildings. Value of all Buildings. Total Value of Lands and Buildings. Amount Added or Deducted by Co. Board of Equalization. Total Value as Equalized by Co. Board. Amount Added or Deducted by State Board of Equalization. Total Value as Equalized by State Board. Page. REMARKS.

Table with columns for property description, acreage, value, and remarks. Includes entries for Raybould, Stillings, Stokes, Stewart, Spain, and Smith.

Assessment of Real Property in *Allen* Township,

DESCRIPTION OF PROPERTY.

No. of Acres of Land Classified.

In Whose Name Assessed.	No. of Entry.	Original Quantity.	Original Proprietor.	Unincorporated Towns.	Feet Front.	Arable and Plow Land.				Meadow and Pasture Land.		Uncultivat'd and Wood Land.	
						Acres.	H.	Acres.	H.	Acres.	H.		
Smith, Giddings & Co	15309	200	Galloway										
Same	7022	86 2/3	R. Haggard										
Same	"	"	"										
Same	14603	40	H. Mann										
Same	3151	1000	W. Barber										
Same	"	"	"	Pollet									
Same	"	"	"	"	200								
Same	"	"	"	"									
Southard J. W. & Eliz.	2980	200	J. Krugny										
Southard John H.	"	"	"										
Stratton Archie	158	1200	C. Simms										
Smith T	"	"	"										
Stoll Catharine	4812	83 2/3	B. Bouscain										
Sprague Elizabeth	"	"	"										
Sprague B. Bailey	"	"	"										
Same Joseph D.	2981	1000	A. Tabor										
Stattin Margaret	3752	100	J. Guillard										
Schlottbeck Jacob & M. C.	3748	200	J. Sullivant										
Staley Walter & Della	2979 2983	2300	Tabor & Sullivant										
Same	2875	1000	J. Wallace										
Stole Fred	3152	200	W. Barber										
Sparks Eliza	158	1200	C. Simms										
Swank Clarissa	"	"	"										
Smith Alex & Eva	3151	1000	W. Barber										

State of Ohio														
Same L. C. Wharton	Lot # 2	A. S. D.												

Thompson Rebecca C	12308	500	M. Vance											
Lehar John	12242-12262	140	Evans & Cithers											
Tanner Geo. H.	7022	86 2/3	R. Haggard											
Tussing L. Benton	12308	1000	M. Vance											
Tussing L. W.	"	"	"											

Vail Estella	15309	200	J. Galloway											
Vermillion Daisy E	6295	100	Barley & Cropper											

1190 41 245 75 514 20

Union County, Ohio, for the Year 1900.

Whole No. of Acres.	Value per Acre excluding Buildings.	Total Value of Lands, excluding Buildings.	Value of all Buildings.			Total Value of Lands and Buildings.	Amount Added or Deducted by Co. Board of Equalization.	Total Value as Equalized by Co. Board.	Amount Added or Deducted by State Board of Equalization.	Total Value as Equalized by State Board.	Page.	REMARKS.
			Houses.	Mills.	Other Buildings.							
1	15	15				15		20				
88 73	13	1155				1155		1110				50
589 39	14	8250				8250		8170				84
38 80	15	585				585		510				
51 60	19	980				980		960				20
27 80	18	500	150		300	950		940				8
2 80	20	55				55		50				5
90	20	1800				1800		1750				40
228 50	14	3200				3200		3160				25
94 50	19	1795	300		300	2395		2370				55
70	17	1190				1190		1140				4
33	15	495	100			595		590				6
16	13	210				210		210				7
35	15	525				525		500				4
40	17	685				685		650				6
25	14	350				350		350				7
15	17	255				255		250				5
42 13	14	590				590		570				5
13	15	195				195		170				6
148	18	2665	200		175	3040		2950				12
63 50	17	1080				1080		1060				95
40	15	600				600		590				20
52 21	13	680				680		660				15
50	14	700	125		150	875		950				16
2 62	18	1116				1116		40				30

Value of Land

Clifford Eaton
Mary Jane (wife)
Chas & Ed Cary
N. Howard
Benj. J. Rinker
C. A. Sibbey

2000 36 29848 1175 925 31948

In Whose Name Assessed.	No. of Entry.	Original Quantity.	Original Proprietor.	Unincorporated Towns.	Feet Front.	No. of Acres of Land Classified.						Whole No. of Acres.	Value per Acre excluding Buildings.	Total Value of Lands, excluding Buildings.	Value of all Buildings.			Total Value of Lands and Buildings.	Amount Added or Deducted by Co. Board of Equalization.		Total Value as Equalized by Co. Board.	Amount Added or Deducted by State Board of Equalization.		Total Value as Equalized by State Board.	Page.	REMARKS.							
						Arable and Plow Land.		Meadow and Pasture Land.		Uncultivat'd and Wood Land.					Houses.	Mills.	Other Buildings.		Added Dollars.	Deducted Dollars.		Added Dollars.	Deducted Dollars.										
						Acres.	H.	Acres.	H.	Acres.	H.				Acres.	H.	Dollars.		Cts.	Dollars.		Dollars.	Dollars.				Dollars.	Dollars.	Dollars.				
Weisz Rosanna	4812	833 1/3	B. Bossian			43						43	11	600				600								7							
Same	"	"	Do									6	20	12	75				75														
Wilber O. & A. Wood	2980	500	J. M. Gregory			65	71					80	21	18	1450	150		100	1700														
Wilber James	"	"	Do			13	15					16	15	18	250				250														
Wilber Alpha D.	"	"	Do			77	50					97	50	20	1950	100		150	2200														
Wilber Owen	2981	1000	T. Carlson			98						123	22		2705	250		100	3055														
Same	2980	800	J. M. Gregory			13	14					16	14	18	250				250														
White Jacob D.	4812	833 1/3	B. Bossian			20						20		14	280				280														
Same	3241	200	C. R. Harrison			2	75					2	75	15	40				40														
Same	4812	833 1/3	B. Bossian			40						40		15	600	100			700														
Wood Mary T.	3681	1000	L. Sullivan			65		4				95		25	2375	300		150	2825														
Wood Luther A.	2669	1000	R. Stephenson			49	10	10				65	10	25	1435	300		200	1735														
Same	2980	800	J. M. Gregory			53						83		18	1495				1495														
Wood James D.	2979	1300	L. Sullivan			60						60		18	1080				1080														
Same	2669	1000	R. Stephenson			70		15				100		27	2700	500		250	3450														
Wood Maria	"	"	Do			47	50	10				63	50	22	1400			100	1400														
Same	"	"	Do			36						30		24	725	100		100	825	90													
Same	"	"	Do			30						30		22	660				660	150													
Willison Robert J.	158	1200	C. Serrino			43	25					53	25	14	745	100			845														
Wells Edward W.	2022	866 2/3	T. Haggard			17						21	00	13	275				275														
Same	15309	260	J. Galloway			24	25					26	25	14	365				365														
Same	14600	40	N. Massie									4	20	12	50				50														
Warner Miller	3151	1000	H. Carter			54						42	50	15	935				935														
Same	3151	9	Do									13		14	180				180														
Same	"	"	Do			2	75					2	75	18	50				50														
Waddell Samuel	158	1200	C. Serrino			52						66		14	925	100		100	1125														
Same	4880	250	J. Hays			5	75					5	75	14	80				80														
Walker Esther M.	2669	1000	R. Stephenson			22	25					43	25	18	775	150			925														
Wallace Thos. P. (trustee)	7022	866 2/3	R. Haggard			40						54		12	650				650														
Wells Edna M.	"	"	Do			6	40					6	40	12	75				75														
Wharton Chas. C.	2983	1000	T. Carlson			31	50					51	50	18	980	150			1130														
Wharton L. C. (tax)	3742	200	J. Wilson			41		11				52		15	780				780														
Same	3152	"	H. Carter			10						10		15	150				150														
Nypans R. P. Leo																																	
						1120	50	263	50							1443	50	27225	2300							1150	30675						

Value of land assessed on road

Added Wood

Thompson & Muffin

35 2475

2nd call for 14%

H. C. Aubright

C. L. Calkin

X

DESCRIPTION OF PROPERTY.										No. of Acres of Land Classified.			Whole No. of Acres.	Value per Acre excluding Buildings.	Total Value of Lands, excluding Buildings.	Value of all Buildings.			Total Value of Lands and Buildings.	Amount Added or Deducted by Co. Board of Equalization.		Total Value as Equalized by Co. Board.	Amount Added or Deducted by State Board of Equalization.		Total Value as Equalized by State Board.	Page.	REMARKS.
In Whose Name Assessed.	No. of Entry.	Original Quantity.	Original Proprietor.	Unincorporated Towns.	Feet Front.	Arable and Plow Land.		Meadow and Pasture Land.		Uncultivat'd and Wood Land.		Houses.				Mills.	Other Buildings.	Added Dollars.		Deducted Dollars.	Added Dollars.		Deducted Dollars.				
Acres.	H.	Dolls.	Cts.	Dollars.	Dollars.	Dollars.	Dollars.	Dollars.	Dollars.	Dollars.	Dollars.	Dollars.	Dollars.	Dollars.	Dollars.	Dollars.	Dollars.	Dollars.	Dollars.	Dollars.							
Clark Sheppard	1502	300	J. Demmy						30						30	30	900		900	890			12				
									30						30	30	900		900								

DESCRIPTION OF PROPERTY.

No. of Acres of Land Classified.

Arable and Plow Land, Meadow and Pasture Land, Uncultivat'd and Wood Land.

Whole No. of Acres, Value per Acre excluding Buildings, Total Value of Lands, excluding Buildings, Value of all Buildings (Houses, Mills, Other Buildings), Total Value of Lands and Buildings, Amount Added or Deducted by Co. Board of Equalization, Total Value as Equalized by Co. Board, Amount Added or Deducted by State Board of Equalization, Total Value as Equalized by State Board, Page, REMARKS.

Table with columns for property description, acreage, and value. Includes entries for various lots and a 'Totals' row.

Totals

Carried from Page 18 & 19, Lands & Buildings, Lands

Large empty grid area for additional property entries.

IN WHOSE NAME ASSESSED.	DESCRIPTION OF PROPERTY.								Value of Lots. Dollars.	VALUE OF ALL BUILDINGS.			Total Value of Lots and Buildings. Dollars.	Amount Added or Deducted by Co. Board of Equalization.		Total Value as Equalized by Co. Board. Dollars.	Amount Added or Deducted by State Board of Equalization.		Total Value as Equalized by State Board. Dollars.	REMARKS.
	No. of In-Lot.	No. of Out-Lot.	What Part.	Street.	Feet.	Street.	Feet.	Houses.		Mills.	Other Buildings.	Added Dollars.		Deducted Dollars.	Added Dollars.		Deducted Dollars.			
								Dollars.		Dollars.	Dollars.									
✓ Olive Jonas C.	10		Original	Main	82.50	Kellians	132	10												
✓ Same	12		"	"	82.50	"	132	10		100										
✓ Same	14		"	"	82.50	"	132	15												
✓ Same	16		"	"	82.50	Bennett	132	15	175											
✓ Olive David & Hannah	1		"	"	82.50	Front	132	15												
✓ Same	3		"	"	82.50	"	132	10	100											
✓ Dwin Beckey	11		addn		82.50	alley	132	10												
✓ Same	12		do		88.50	do	132	10	100											
✓ Larry P. J.	8		original	Railroad	82.50		132	10												
✓ Larry Abel M.	13		"	Main	82.50		132	15	100											a B Robinson
✓ Same	15		"	"	82.50	Bennett	132	15												
✓ Ludwick Mrs.	4		"	"	82.50		132	10	100											
✓ Same	6		"	"	82.50		132	8												Rufus Warford
✓ Same	8		"	"	82.50	William's	132	8												Same
✓ Lloyd Mary E.	20		"	"	82.50		132	10												Same
✓ Roland Harriet H.	10		addn.	Railroad	32.	alley	32	40	125											
✓ Marks Rachel Ann.	17		original	Main	82.50	Bennett	132	10												
✓ Same	19		"	do	82.50		132	10	150											
✓ Same	21		"	"	82.50		132	10												
✓ Same	23		"	"	82.50	Carlin	132	10												
✓ Parnor John	14		addn	Railroad	82.50			15												
✓ Robinson Adolphus B.	12		addn	Railroad	44	alley	132	10	175											
✓ Smith John Maggie	10		addn	Railroad	50.50		132	10												
✓ Smith Robert	18		original	Main	82.50	Bennett	132	8												
✓ Smith Kaddings Leo	1		addn	Railroad	216.50		141.90	8												
✓ Same	2		"	"	82.50		132	8												
✓ Same	3		"	"	82.50		132	8												
✓ Same	4		"	"	82.50		132	8												
✓ Same	5		"	"	82.50		132	10												
✓ Same	6		"	"	82.50	alley	132	10												
✓ Same	7		"	"	82.50		132	10												
✓ Same	9		"	"	82.50	alley	132	10												
✓ Same	13		"	"	82.50		132	15	100											

Potterburg

IN WHOSE NAME ASSESSED.	DESCRIPTION OF PROPERTY.							Value of Lots. Dollars.
	No. of In-Lot.	No. of Out-Lot.	What Part.	Street.	Feet.	Street.	Feet.	
Warner Muller	2		Ang	Main	82 50	Front	132	9
Same	9		"	"	82 50	Millain	132	15
Same	11		"	"	82 50	"	132	15
Warner Francis	7		"	"	82 50	Millain	132	9
Warner Francis & Muller	5		"	"	82 50	"	132	9

VALUE OF ALL BUILDINGS.			Total Value of Lots and Buildings. Dollars.	Amount Added or Deducted by Co. Board of Equalization.		Total Value as Equalized by Co. Board. Dollars.	Amount Added or Deducted by State Board of Equalization.		Total Value as Equalized by State Board. Dollars.	REMARKS.
Houses. Dollars.	Mills. Dollars.	Other Buildings. Dollars.		Added Dollars.	Deducted Dollars.		Added Dollars.	Deducted Dollars.		
			9			10				
100			115			10				
			15			20				
			9			10				
			9			10				

DESCRIPTION OF PROPERTY.

Value of Lots.

IN WHOSE NAME ASSESSED.

No. of In-Lot.

No. of Out-Lot.

What Part.

Street.

Feet.

Street.

Feet.

Dollars.

VALUE OF ALL BUILDINGS.

Total Value of Lots and Buildings.

Amount Added or Deducted by Co. Board of Equalization.

Total Value as Equalized by Co. Board.

Amount Added or Deducted by State Board of Equalization.

Total Value as Equalized by State Board.

REMARKS.

Carried from Page	50451	-	-	-	-	-	-	341
"	52453	-	-	-	-	-	-	57
							Total	398

Houses.	Mills.	Other Buildings.	Total Value of Lots and Buildings.	Added Dollars.	Deducted Dollars.	Total Value as Equalized by Co. Board.	Added Dollars.	Deducted Dollars.	Total Value as Equalized by State Board.
1125		100	1225			1225			1225
100			1100			1100			1100
			1225			1225			1225

**ALLEN TP.
UNION COUNTY
1900**