

**PARIS TP.  
UNION COUNTY  
1890**

# APPRAISER'S ACCOUNT.

TREASURY OF UNION COUNTY.

To J. A. Henderson Land Appraiser of Paris Township, Dr.

THE DATE OF EACH DAY	
Employed in making said Appraisement, was as follows:	
1 day of <u>Apr 4<sup>th</sup></u>	..... day of .....
6 day of <u>Apr 14<sup>th</sup></u>	..... day of .....
6 day of <u>Apr 21<sup>st</sup></u>	..... day of .....
6 day of <u>Apr 28<sup>th</sup></u>	..... day of .....
5 day of <u>May 5<sup>th</sup></u>	..... day of .....
6 day of <u>May 12<sup>th</sup></u>	..... day of .....
5 day of <u>May 19<sup>th</sup></u>	..... day of .....
6 day of <u>May 26<sup>th</sup></u>	..... day of .....
6 day of <u>June 2<sup>nd</sup></u>	..... day of .....
6 day of <u>June 9<sup>th</sup></u>	..... day of .....
6 day of <u>June 16<sup>th</sup></u>	..... day of .....
6 day of <u>June 23<sup>rd</sup></u>	..... day of .....
6 day of <u>June 30<sup>th</sup></u>	..... day of .....
6 day of <u>July 7<sup>th</sup></u>	..... day of .....
4 day of <u>July 14<sup>th</sup></u>	..... day of .....
6 day of <u>July 21<sup>st</sup></u>	..... day of .....
6 day of <u>July 28<sup>th</sup></u>	..... day of .....
6 day of <u>Aug 4<sup>th</sup></u>	..... day of .....
1 day of <u>Aug 11<sup>th</sup></u>	..... day of .....
<u>99 days</u>	

For services rendered in appraising the Real Estate of said Township, for the year 1890, occupying 99 days, between the 3 day of April and the 11 day of August at \$ 2 per day, \$ 198<sup>00</sup>

And the said J. A. Henderson being duly sworn, solemnly declares that the number of days herein stated, were necessarily occupied in the appraisement of said Township, and that this account is in all respects just and true.

(Signed,) J. A. Henderson Appraiser.

Sworn to and subscribed before me, this 11 day of August 1890.

(Signed) Geo M W Peck Auditor of said County.

Received, \_\_\_\_\_ 1890, of the Auditor of Union County, an order on the Treasurer of said County, for \_\_\_\_\_ Dollars, \_\_\_\_\_ Cents,

in full of the above account.

\$ \_\_\_\_\_ (Signed,) J. A. Henderson Appraiser.

## APPRAISER'S OATH.

The State of Ohio, Union County, ss.

I, Paris J. A. Henderson Land Appraiser for  
Paris Township, in the County of Union, and State of Ohio, do solemnly  
swear that the return to which this is attached contains a correct description of each parcel of Real Property, within said  
district, as far as I have been able to ascertain the same, and that the value attached to each parcel in said return is,  
as I verily believe, the full value thereof. Estimated agreeably to the rules prescribed therefor in the act for levying taxes  
on all property of this State, according to its true value.

Signed, J. A. Henderson  
Appraiser of said Township.

Sworn and subscribed to before me, the undersigned authority, this

11 day of August, A. D. 1890.

Signed, Wm M. Fox  
Auditor of said County.

# OFFICIAL STATEMENT OF SURVEYS.

No. of Original Survey.	Original Quantity.	Original Proprietors.	Water Course.	Page.	No. c
1 1913	800	Thomas Tennon	Mill Creek	4	5 5006
2 2254	1000	Edward Douse	Mill Creek	8	5053 5136
2256	1000	Edward Douse	Mill Creek	9 + 10	5138
3 3350	1087	Edward Douse	Mill Creek	8	5140 5141
3351	1087	Edward Douse	Mill Creek	6 & 10	5292
3352	800	Edward Douse	Mill Creek	7	5390
3353	800	Edward Douse	Mill Creek	6 & 10	5392
3354	1087	Edward Douse	Mill Creek	2 & 10 & 11	5414
4 4066	750 <sup>2</sup> / <sub>3</sub>	John Overton	Mill Creek	5 & 10	5503 5728
4069	1000	Elizabeth Rickman	Mill Creek	11-9	
4072	600	Elizabeth Rickman	Mill Creek	7	12 12020
4073	666 <sup>2</sup> / <sub>3</sub>	Elizabeth Rickman	Mill Creek	3	12314
4074	600	Benjamin Biggs	Mill Creek	4	
4075	666 <sup>2</sup> / <sub>3</sub>	Benjamin Biggs	Mill Creek	4	


WE H  
Course  
situate

# OFFICIAL STATEMENT OF SURVEYS.

Page.	No. of Original Survey.	Original Quantity.	Original Proprietors.	Water Course.	Page.
4	5006	200	Bazaleel Norris	Darby's creek	2
	5053	126	Peter Manifold	Darby's creek	2
8	5136	800	John Pride	Mill creek	5
9 + 10	5138	666 $\frac{2}{3}$	Baylor Hill	Mill creek	5
	5140	433 $\frac{1}{3}$	Richard B. Anderson	Mill creek	8
8	5141	100	William Steele	Mill creek	8
10	5292 <sup>9</sup> 1239.8	440	James Salloway Jr	Darby's creek	2
7	5390	666 $\frac{2}{3}$	Robert Means	Mill creek	7
10	5392	642	Robert Means	Mill creek	6
10 + 11	5414	500	Nathan Lamme	Mill creek	2
	5503	540	Robert Means	Mill creek	6
10	5728	1567	Robert Means	Mill creek	2 & 3
12	12020	44	James Salloway Jr	Darby's creek	2
3	12314	90	William Withers	Darby's creek	2

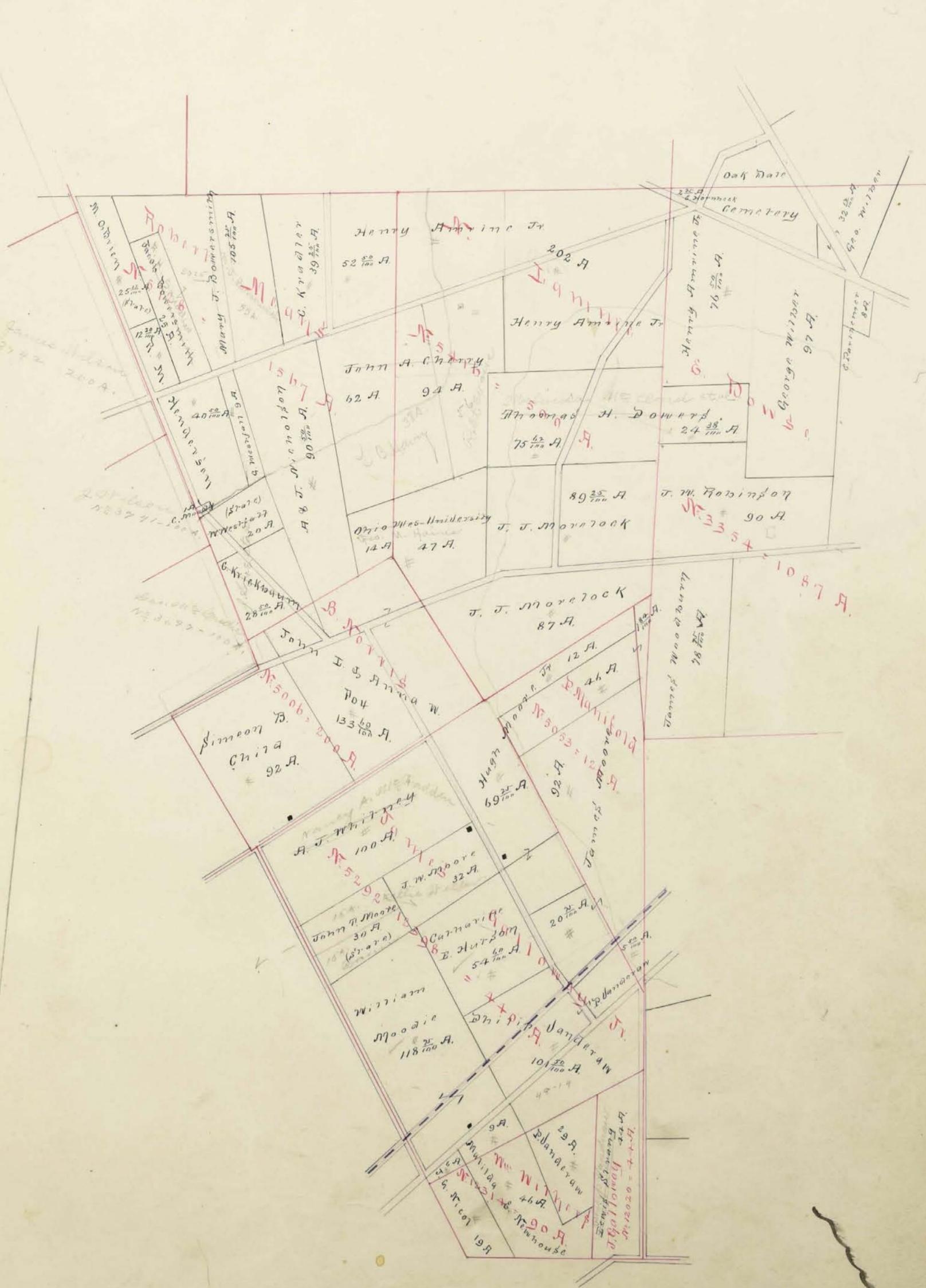
WE HEREBY CERTIFY, that the foregoing is a true Schedule of the Original Surveys, Quantities, Proprietors, and Water Courses, taken from the Official Records, in the offices of the Auditor and Surveyor of Union County, Ohio, in which are situate the Lands and Lots assessed for taxation in Paris Township, Union County, Ohio.

\_\_\_\_\_  
 \_\_\_\_\_  
 \_\_\_\_\_





SCALE, 80 POLES TO AN INCH.

2-10

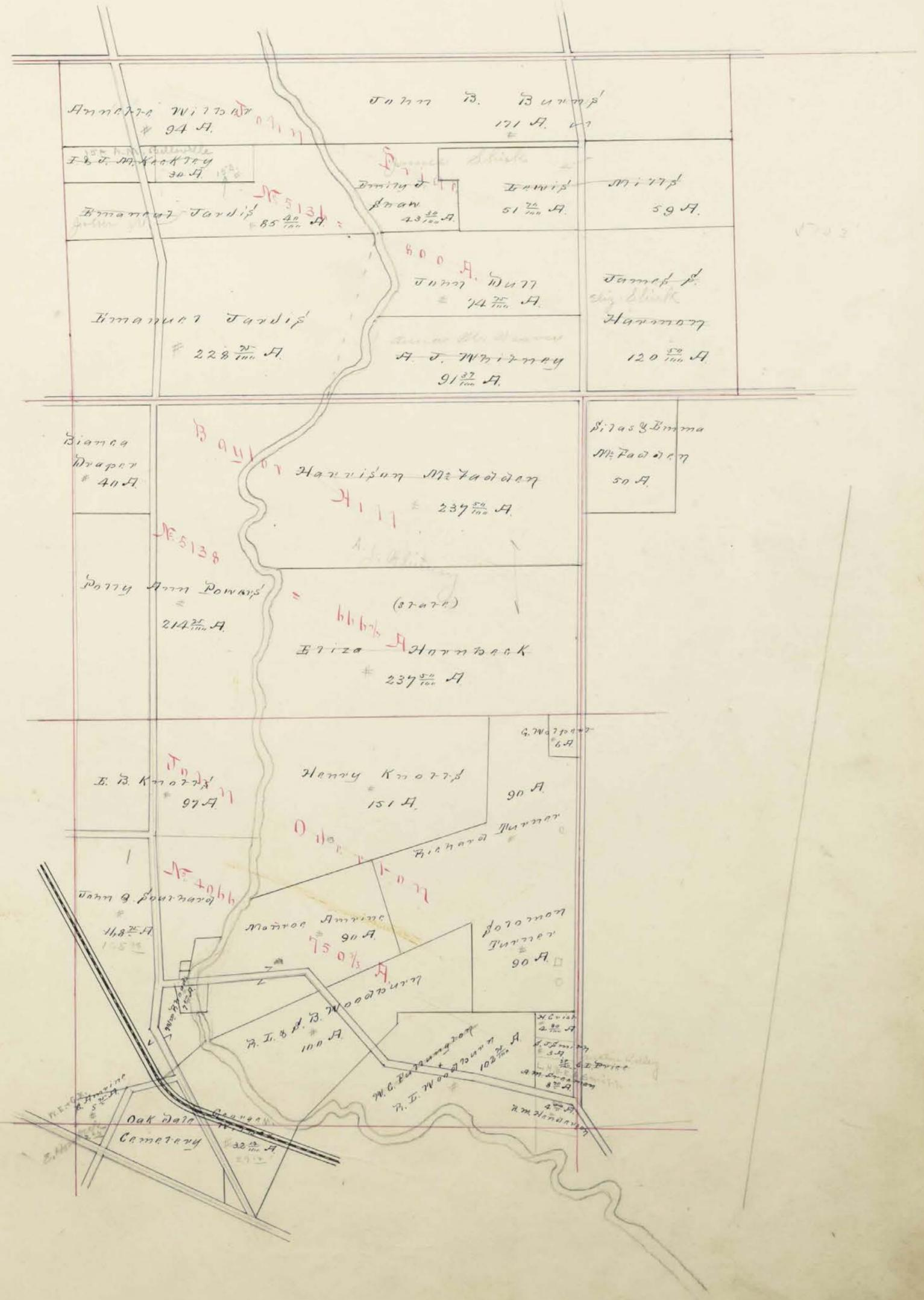


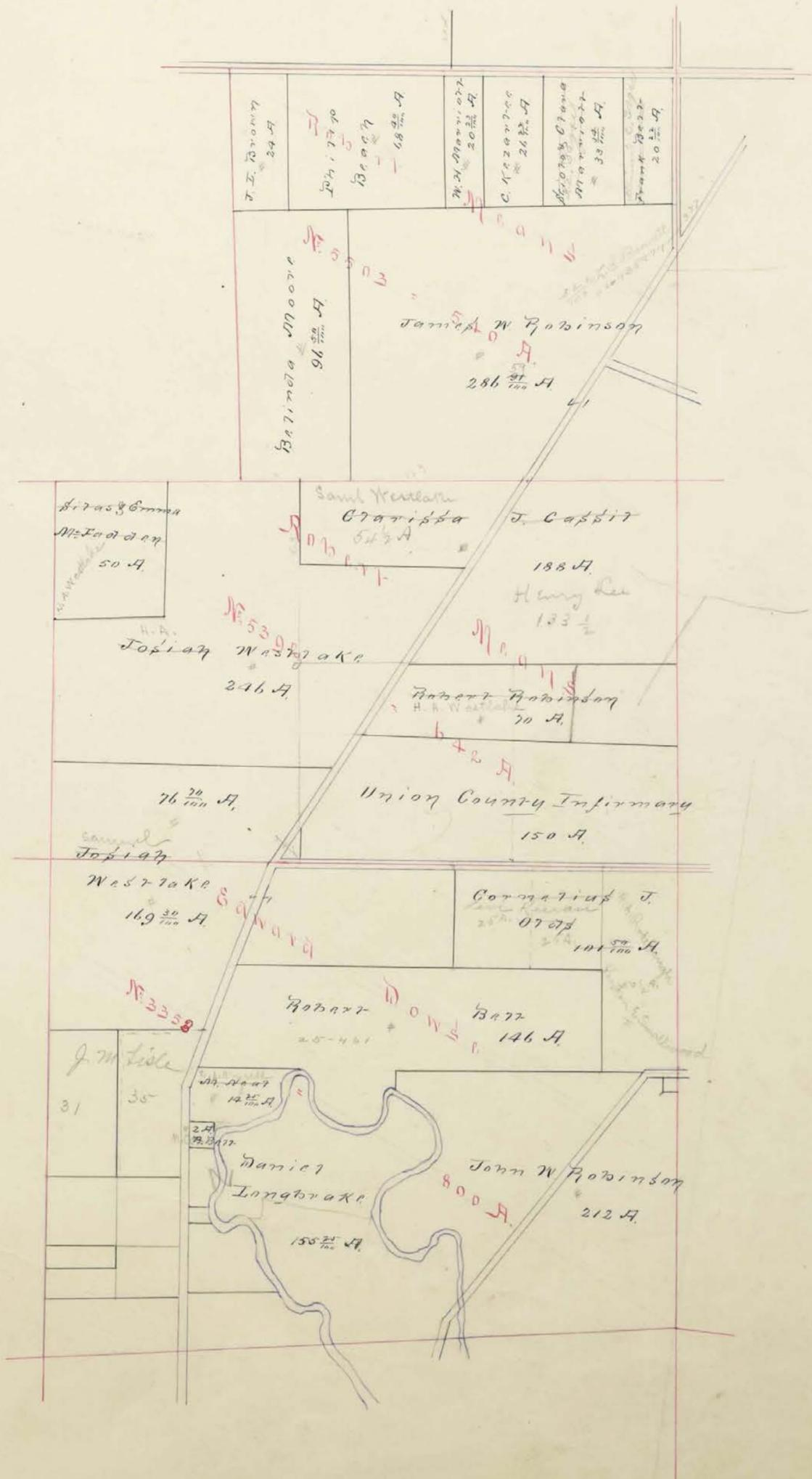





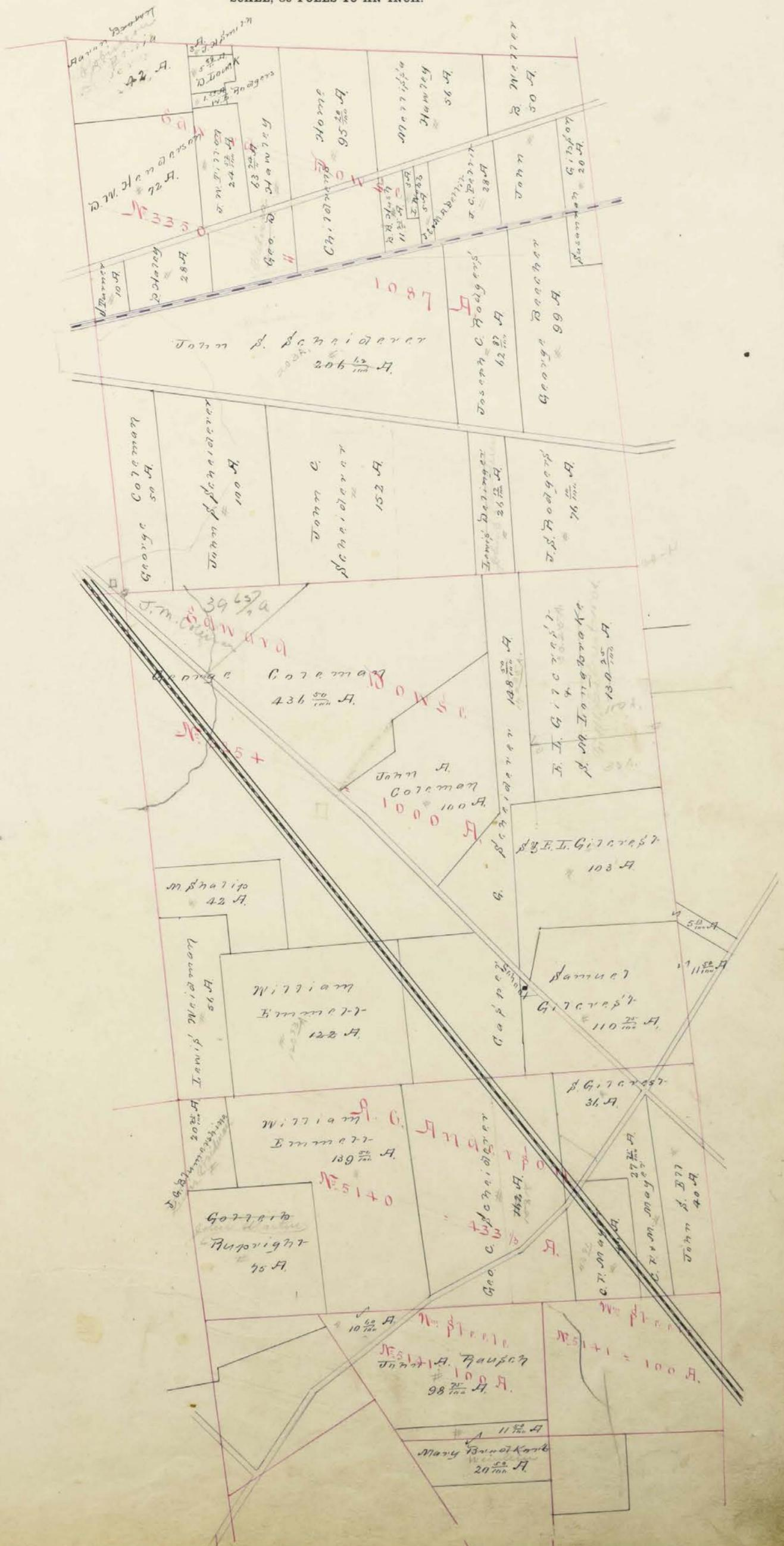



*Bank*








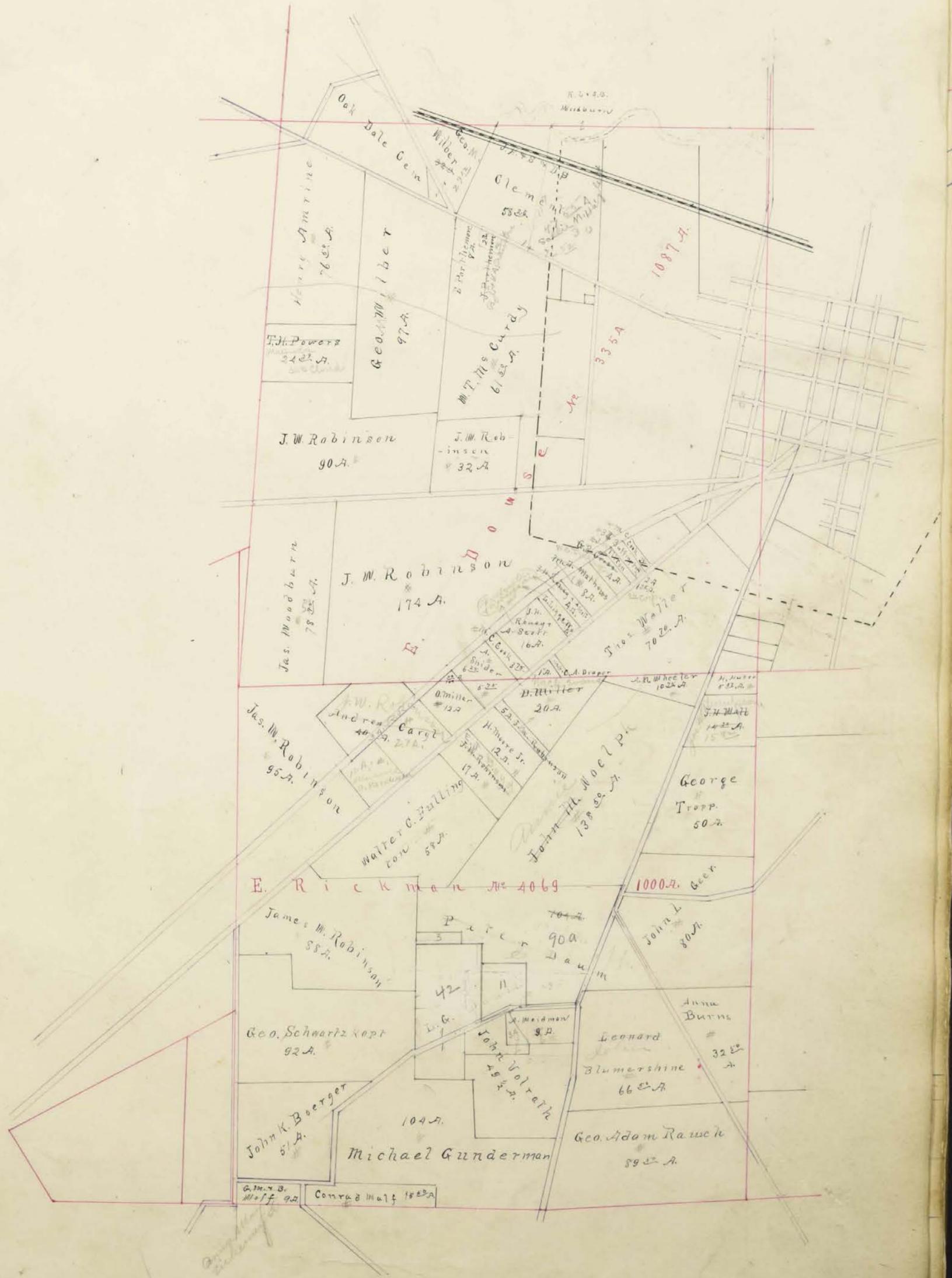




162  
 159.16  
 252.12



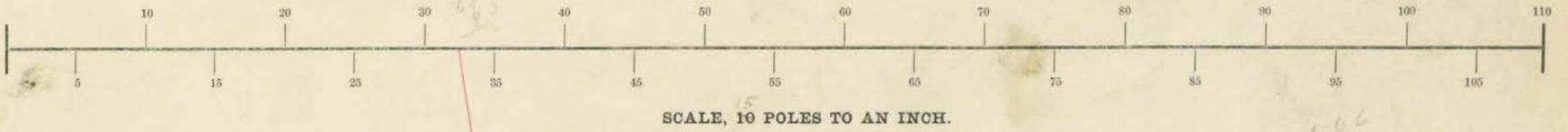
SCALE, 80 POLES TO AN INCH.







# Town of Marysville



Refer to page 13

Refer to page 15

Refer to page 14

O.L. 3

O.L. 6

188	187	186	185
184	183	182	181
180	179	178	177
176	175	174	173
172	171	170	169
168	167	166	165

239	238	237	236	235
234	233	232	231	230
229	228	227	226	225
224	223	222	221	220
219	218	217	216	215

246	245	244	243	242	241	240	239
238	237	236	235	234	233	232	231
230	229	228	227	226	225	224	223
222	221	220	219	218	217	216	215
214	213	212	211	210	209	208	207

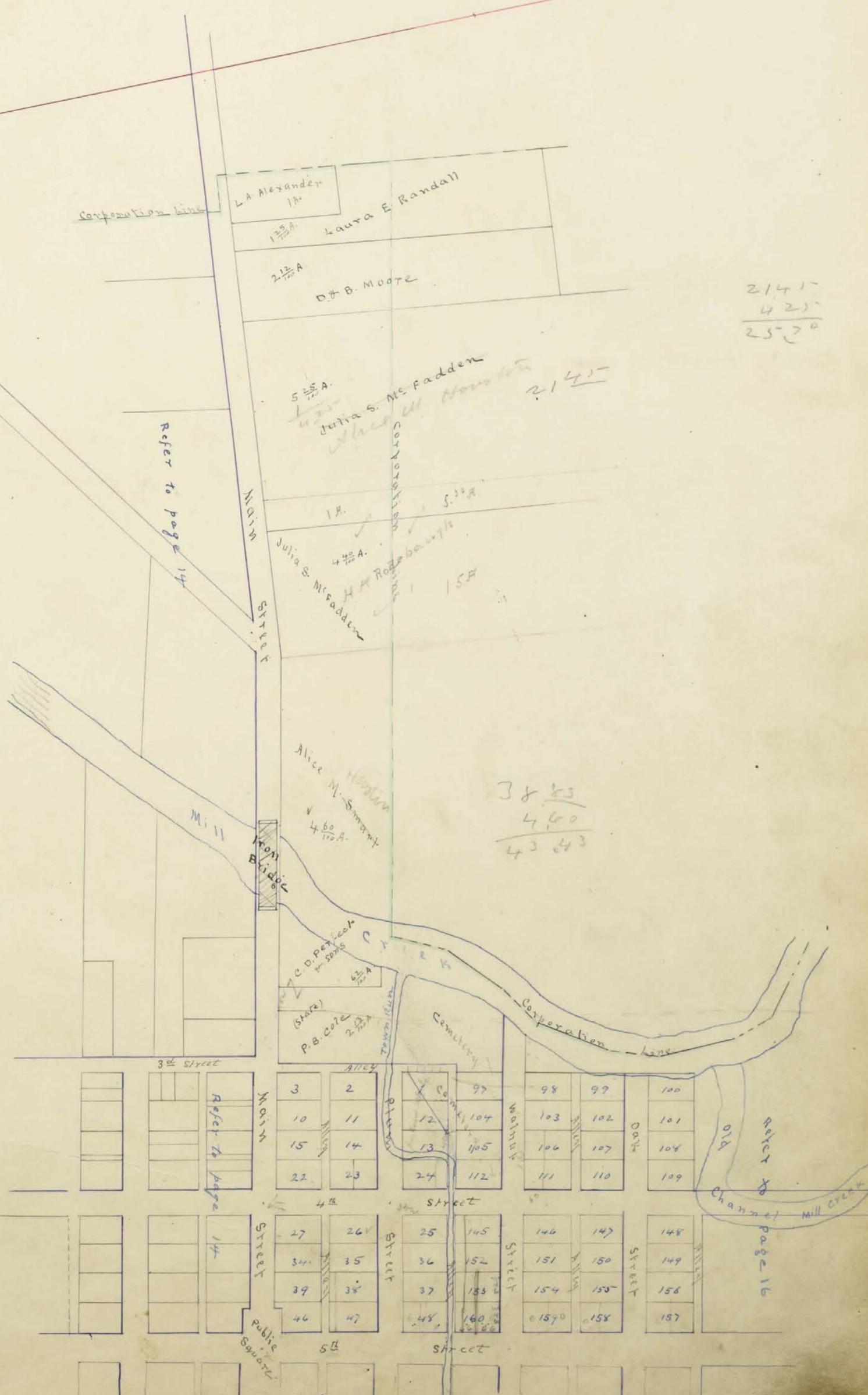
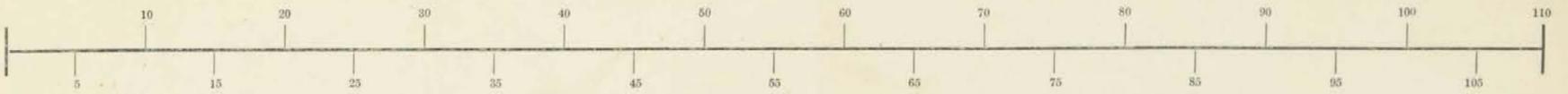
6	5	4
7	8	9
15	17	16
19	20	21

285	284	283	282	281	280	279
278	277	276	275	274	273	272
271	270	269	268	267	266	265
264	263	262	261	260	259	258
257	256	255	254	253	252	251

295	294	293	292	291	290	289
288	287	286	285	284	283	282
281	280	279	278	277	276	275
274	273	272	271	270	269	268
267	266	265	264	263	262	261

30	29	28
31	32	33
47	41	40
43	44	45

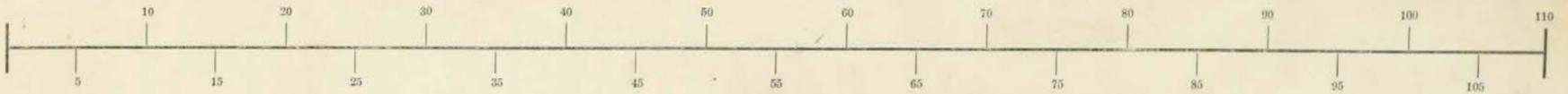
30	29	28
31	32	33
47	41	40
43	44	45



2141  
425  
2570

3883  
460  
4343

- Refer to page 19 -



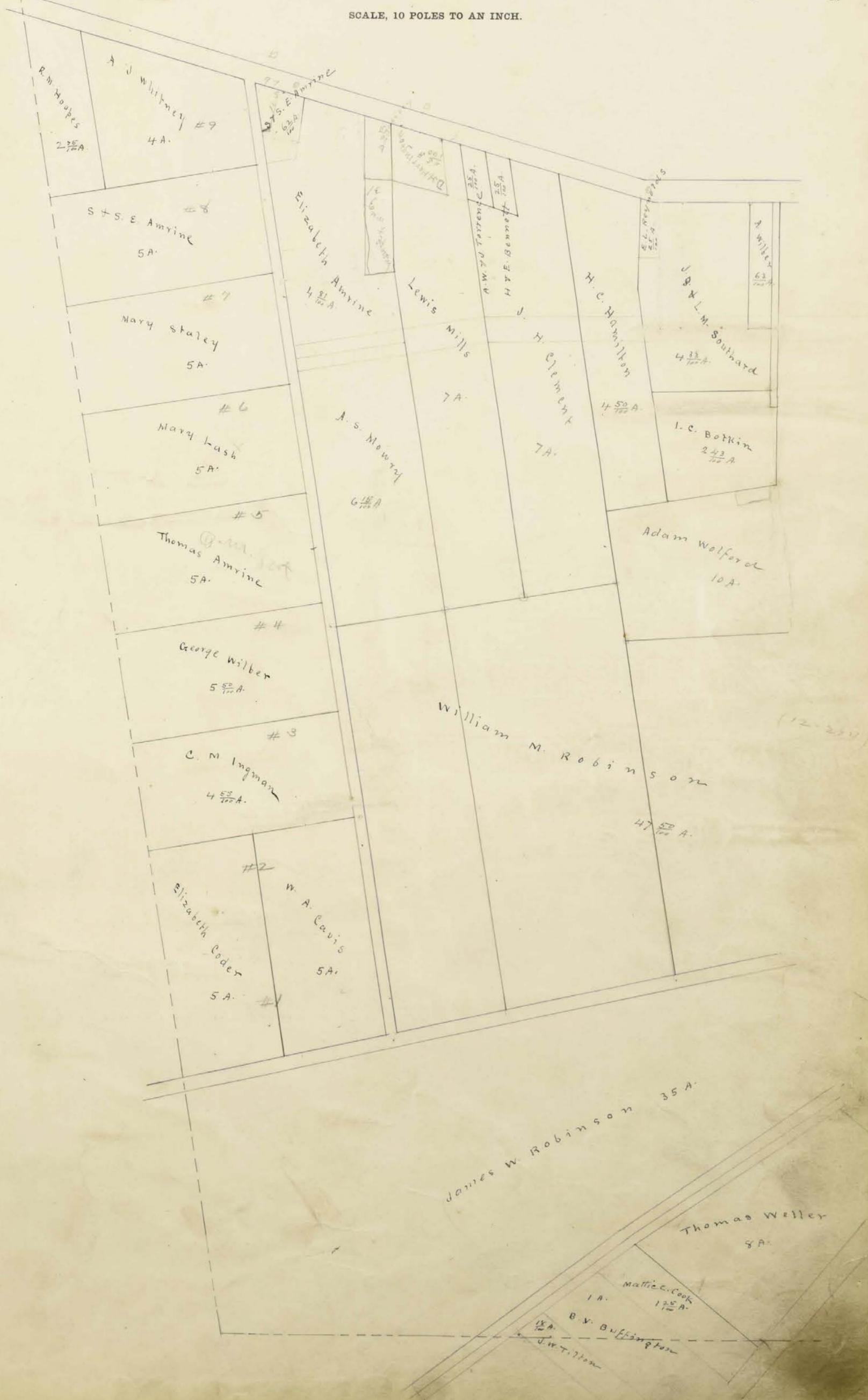

SCALE, TO POLES TO AN INCH.

56-408+409  
63-531



page 19

- Refer to Page 20 -



SUBDIVISION  
OF THE  
**I. C. BOTKIN**  
Estate

West Fifth Street

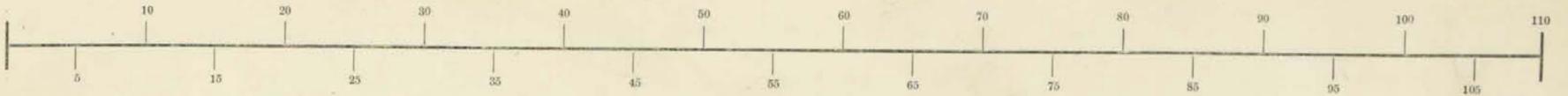


West Sixth Street 66 FT.

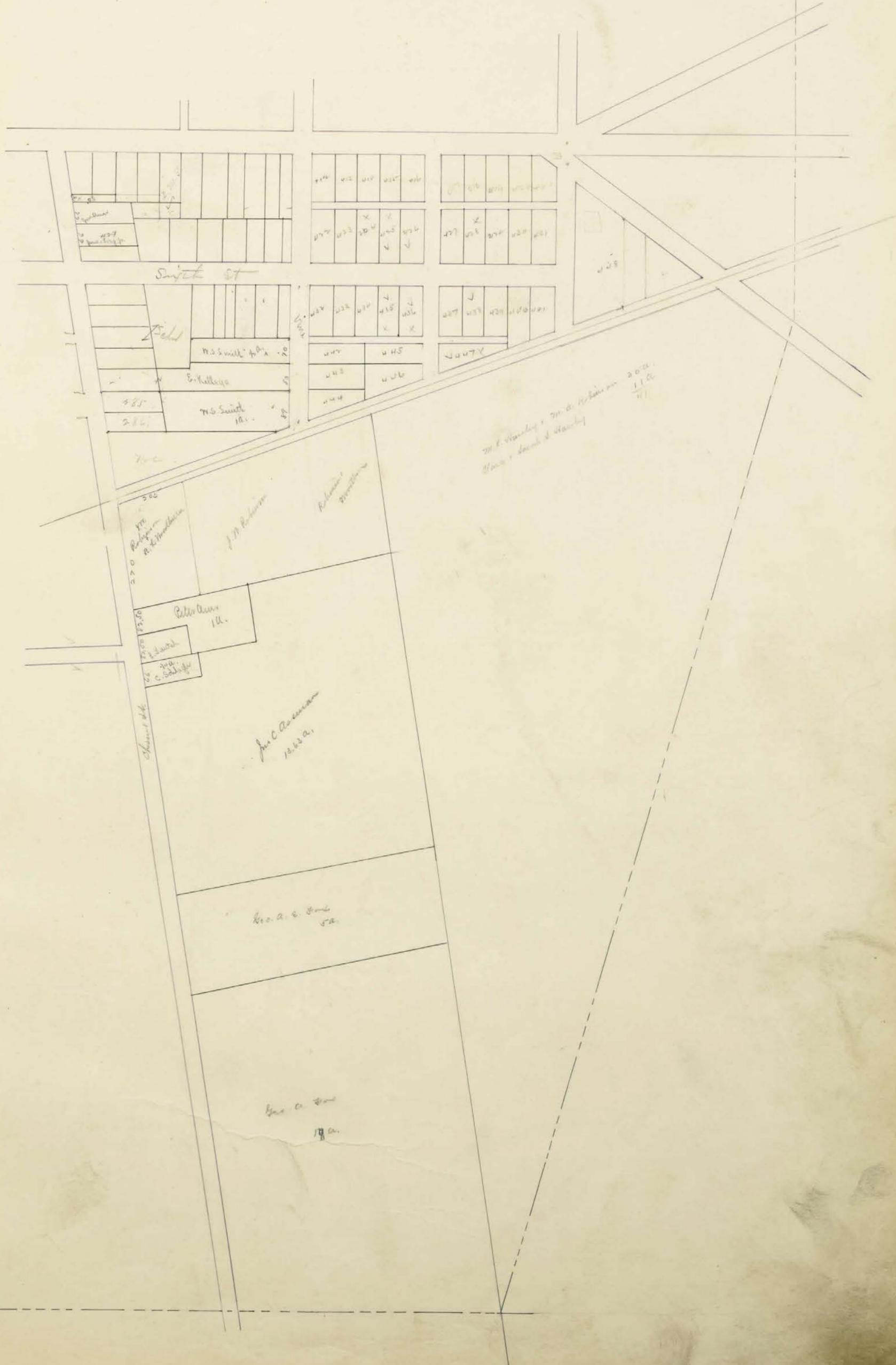



M. R. L. Partridge


A. S. Mowry }  
John Wiley } Commissioners  
C. S. Chapman }







~~Town~~ of Subdivision S. M. Cherry Estate

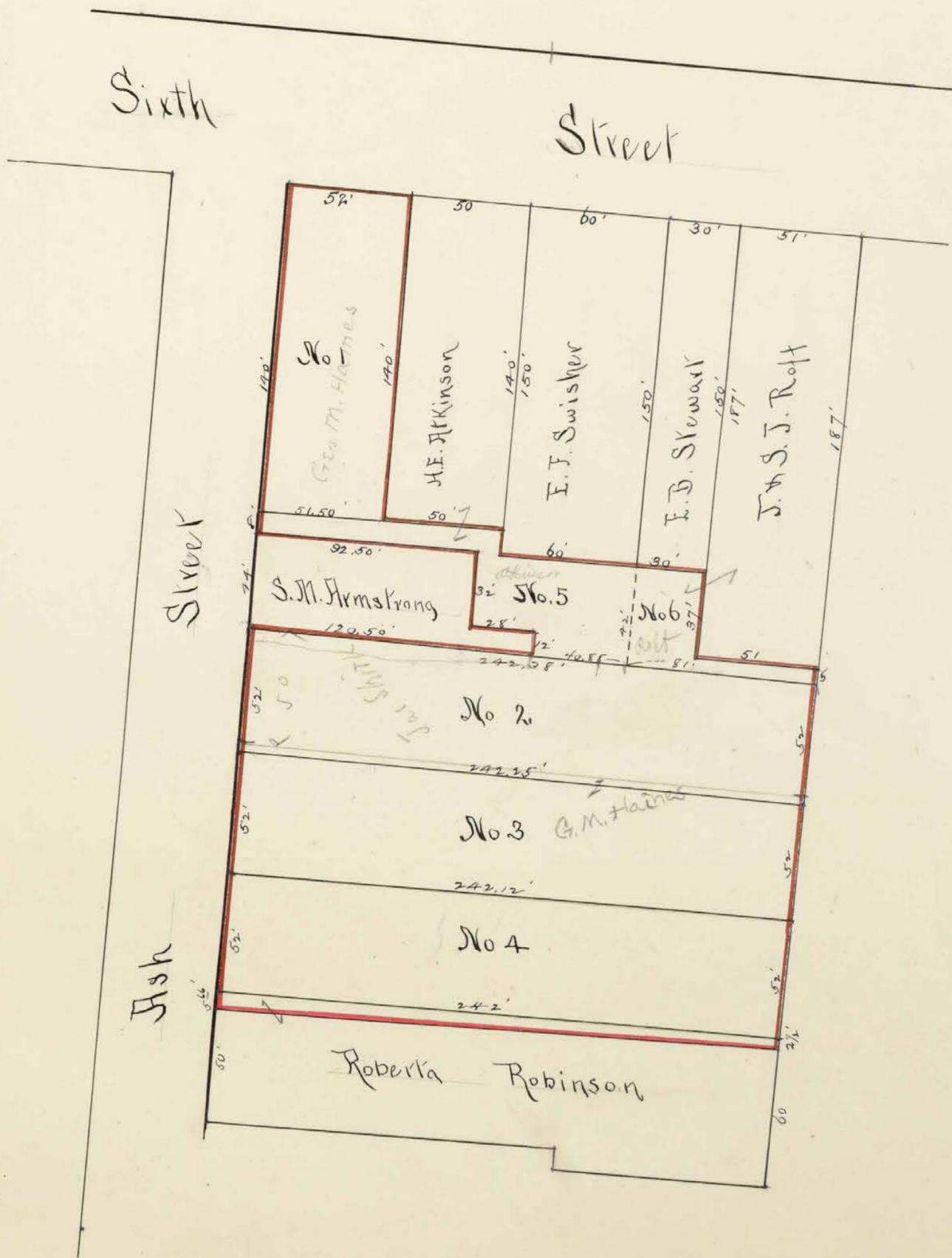


Sixth

Street

Street

Fisk



$$\begin{array}{r} 15 \\ 3 \\ \hline 47 \end{array}$$

In Whose Name Assessed.	No. of Entry.	Original Quantity.	Original Proprietor.	Unincorporated Towns.	Feet Front.	No. of Acres of Land Classified.						Whole No. of Acres.	Value per Acre excluding Buildings.	Total Value of Lands, excluding Buildings.	Value of all Buildings.			Total Value of Lands and Buildings.	Amount Added or Deducted by Co. Board of Equalization.		Total Value as Equalized by Co. Board.	Amount Added or Deducted by State Board of Equalization.		Total Value as Equalized by State Board.	REMARKS.	
						Arable and Plow Land.		Meadow & Pasture Land.		Uncultivated and Wood Land.					Houses.	Mills.	Other Buildings.		Added Dollars.	Deducted Dollars.		Added Dollars.	Deducted Dollars.			
						Acres.	H.	Acres.	H.	Acres.	H.				Dollars.	Dollars.	Dollars.		Dollars.	Dollars.		Dollars.	Dollars.			Dollars.
<i>Amines Harry J.</i>	1416	500	<i>H. Linnon</i>			52	100	50				202	25	5020	250		5270	451	4819	698	4121	20				
<i>Same</i>	1913	500	<i>T. Linnon</i>			30	40	65				135	24	3250			3250	288	2912	421	2491	50				
<i>Same</i>	3354	1087	<i>C. Dorce</i>				50	2650				76	50	1870	400	100	2370	170	2220	321	1899	20				
<i>Same</i>	5728	1567	<i>R. Meaul</i>				20	3250				52	50	1410			1410	126	1284	185	1099	10				
<i>Amines James M.</i>	5728	1567	<i>R. Meaul</i>			10	40	868				58	63	1840			1840	120	1220	176	1044					
<i>Same</i>	5728	1567	<i>Same</i>			18	34	5				50	24	1190			1190	107	1083	156	927	10				
<i>Same</i>	5728	1567	<i>Same</i>			12	1580					27	30	640			640	57	583	84	499	10				
<i>Adamsen Charles H.</i>	5728	1567	<i>R. Meaul</i>			18	18					26	25	640	100		740	57	683	99	584	10				
<i>Amines Monroe</i>	4116	751 3/8	<i>J. Outen</i>			34	54	2				70	28	2480	250	50	2780	223	2557	370	2187	40				
<i>Amines Harry C.</i>	4073	666 2/3	<i>C. Rickman</i>			17	320					15	40	360			360	32	328	47	281	10				
<i>Argy Harriet</i>	5390	666 2/3	<i>R. Meaul</i>				1288					12	88	210	100	100	410	18	392	56	336	20				
<i>Brown John S.</i>	5513	540	<i>R. Meaul</i>			24						27	25	590			590	53	537	77	460	10				
<i>Brown Aaron</i>	3350	1087	<i>C. Dorce</i>				4	38				42	27	1130			1130	101	1029	148	881					
<i>Same</i>	3352	500	<i>same</i>			33	41	12				86	28	2400			2400	216	2184	316	1868					
<i>Thunerschine George</i>	3352	500	<i>C. Dorce</i>			15	10	1055				35	50	320	150		1260	99	1161	168	993	20				
<i>Bishops John George</i>	2256	1000	<i>C. Dorce</i>			64	32	7525				171	25	4740	600	100	5440	426	5014	726	4288	60				
<i>Burns Emanuel</i>	2256	1000	<i>C. Dorce</i>			71	63	3075				164	25	4920	750	250	5920	442	5478	794	4684	10				
<i>Beach Adam</i>	2256	1000	<i>C. Dorce</i>			28	20	4				52	23	1200	400	50	1650	108	1542	223	1319					
<i>Burns Anna</i>	2256	1000	<i>C. Dorce</i>			48	34	3525				117	25	3160	150	100	3410	284	3126	453	2673					
<i>Same</i>	4069	1000	<i>C. Rickman</i>					3250				32	50	790			790	71	719	104	615	20				
<i>Burns John B.</i>	5136	801	<i>J. Prida</i>			50	101	20				121	35	5880	350	250	6480	100	5296001	870	5731	50				
<i>Burns J. &amp; Catharine</i>	5728	1567	<i>R. Meaul</i>			30	20	10				60	24	1410	300	70	1780	126	1654	239	1415	30				
<i>Burnsmith Jacob</i>	5728	1567	<i>R. Meaul</i>			3	12	10				25	28	690			690	62	628	91	537	10				
<i>Burnsmith Mary J.</i>	5728	1567	<i>R. Meaul</i>			48	42	1525				105	25	3180	200	100	3480	281	3149	456	2693	30				
<i>Burnsmith Simeon</i>	5728	1567	<i>R. Meaul</i>			21	20					21	25	480	150		630	43	587	85	502	10				
<i>Belville Sylvanus</i>	5390	666 2/3	<i>R. Meaul</i>			7	6450					71	50	1580	400	200	2160	100	1402120	307	1813	10				
<i>Belville Nicholas</i>	5390	666 2/3	<i>R. Meaul</i>			23	12	2650				41	50	1030	200		1230	92	1138	163	975	20				
<i>Bennett Martha C.</i>	5390	666 2/3	<i>R. Meaul</i>			18	1467					32	67	580			580	52	528	76	452	10				
<i>Same</i>	5390	666 2/3	<i>Same</i>					53				53	18	950	150	100	1200	85	1115	160	955	10				
<i>Bothern Isaac C.</i>	5390	666 2/3	<i>R. Meaul</i>			11	1200					23	22	480	150	100	630	36	614	89	525	10				
<i>Belville D. S.</i>	4075	666 2/3	<i>B. Biggs</i>			30	31	1075				71	25	1780	200	100	2080	160	1920	278	1642	20				
<i>Thunerschine Leonard</i>	4069	1000	<i>C. Rickman</i>			19	32	1550				66	50	1490	150		1640	134	1506	218	1288	40				
<i>Thunerschine John P.</i>	5140	400 1/2	<i>C. W. Anderson</i>					2025				20	25	440			440	39	401	58	343					
<i>Boger John S.</i>	4069	1000	<i>C. Rickman</i>			8	18	30				51	25	1250			1250	112	1138	164	974	20				
<i>Biddert Mary</i>	5141	100	<i>H. Steele</i>			11	50					11	50	20			230	20	210	30	180					
<i>Sightler Harrison</i>	5728	1567	<i>R. Meaul</i>			6						6	22	130		100	230	11	219	31	188					
<i>Sightler J. M.</i>	5728	1567	<i>R. Meaul</i>			8	478					12	28	300			300	27	273	39	234					
<i>Sightler Martha</i>	5728	1567	<i>R. Meaul</i>			3						3	20	60			60	5	55	7	48					
<i>Barker Susan</i>	5728	1567	<i>R. Meaul</i>			4						4	25	100			100	9	91	13	78					
<i>Sightler Anna J.</i>	1913	500	<i>T. Linnon</i>			28	53	770				88	25	2210	100	50	2360	198	2162	313	1449	10				
<i>Burns Amos</i>	1913	500	<i>T. Linnon</i>			7	15					22	20	440			440	39	401	58	343					
<i>Same</i>	1913	500	<i>Same</i>			15	19	525				39	25	870	150		1040	80	960	139	821	10				
<i>Same</i>	4074	600	<i>B. Biggs</i>					675				6	25	170		100	270	15	255	36	219					
						80925	1112	53	57688							248718	64020	6650	1870	71840	200	6744	65796	9542	56454	650



In Whose Name Assessed.	No. of Entry.	Original Quantity.	Original Proprietor.	Unincorporated Towns.	Feet Front.	No. of Acres of Land Classified.			Whole No. of Acres.	Value per Acre excluding Buildings.	Total Value of Lands, excluding Buildings.	Value of all Buildings.			Total Value of Lands and Buildings.	Amount Added or Deducted by Co. Board of Equalization.		Total Value as Equalized by Co. Board.	Amount Added or Deducted by State Board of Equalization.		Total Value as Equalized by State Board.	REMARKS.				
						Arable and Plow Land.	Meadow & Pasture Land.	Uncult'ed and Wood Land.				Houses.	Mills.	Other Buildings.		Added Dollars.	Deducted Dollars.		Added Dollars.	Deducted Dollars.						
						Acres.	H.	Acres.				H.	Acres.	H.		Dollars.	Cts.		Dollars.	Dollars.			Dollars.	Dollars.	Dollars.	Dollars.
* Crane E. J.	5390	666 <sup>2</sup> / <sub>3</sub>	R. Means			10	6.73			16	73	20	320	200	150	670	28	642	93	549	10					
* Elliott Helen (Wife)	1913	700	T. Kemmer			25	31	10.66		66	66	23	1520			1520	136	1384	200	1184	10					
Same	4074	600	B. Biggs			12		8		20		23	460			460	41	419	60	359						
* Emmitt Williams	5140	433 <sup>1</sup> / <sub>3</sub>	R. C. Anderson			75	49	15.75		139	75	23	3210		100	3310	288	3022	437	2585						
Same	5141	100	W. Steele			10.60				10	60	27	280	300		580	25	555	80	475	10					
Same	2254	1000	E. Dower			50	12	60		122		22	2690			2690	242	2448	353	2095						
* Estep Benjamin	3352	700	E. Dower					10		10		30	300			300	27	273	39	234						
Same	3352	700	Same					5.10		5	10	32	150	100		250	13	237	34	203	10					
* Ell John S.	5140	433 <sup>1</sup> / <sub>3</sub>	R. C. Anderson			12	8	20		40		23	1120			1120	100	1020	147	873						
* Fencil Martin	2256	1000	E. Dower			11	11	3		25		24	590		100	690		53	637	92	545	10				
* Foley Thomas	5728	1567	R. Means			31	40	20		100		25	2490	100	100	2690	100	233	2557	370	2187	10				
* Fox John C. Anna D.	5728	1567	R. Means			40	60	33.69		123	69	25	3280	100	50	3480		295	3135	453	2682	10				
* Fullington Walter C.	4069	1000	E. Richman				43	15		58		25	1420	210		1620		127	1493	216	1277	20				
* Gess John S.	4069	1000	E. Richman			16	39	25		30		23	1820	200	200	2220		163	2057	298	1759	20				
* Sunderman Michael	4069	1000	E. Richman			40	39	23		104		22	2270	480	100	2820		204	2616	379	2237	20				
* Kiderick Samuel H.	5140	433 <sup>1</sup> / <sub>3</sub>	R. C. Anderson				36			36		28	1000			1000		90	910	131	779	10				
Same	2254	1000	E. Dower			65	25	30.75		110	25	28	3070	300	150	3520		276	3244	469	2775	30				
* Kiderick Samuel and Ch.	2254	1000	E. Dower			10	43	50		103		27	2780			2780		250	2530	366	2164					
* Libson Susanna	3352	1037	E. Dower			15		5		23		27	540			540		48	492	71	421					
* Gray Elias S.	5728	1567	R. Means			20				20		23	460			460		41	419	60	359					
Same	5728	1567	Same			8	7			15		24	350	200		600		31	569	42	467	10				
* Goss James	4075	666 <sup>2</sup> / <sub>3</sub>	E. Richman			50	126	15.50		191	50	26	4900	420	200	5520		441	5079	736	4343	30				
* Goss Clarinda S. A.	4073	666 <sup>2</sup> / <sub>3</sub>	E. Richman					17.75		17	75	22	390			390		62	328	47	281					
* Harsh E. A. M. Longest	2254	1000	E. Dower			28	40	62.25		130	25	23	3260			3260		293	2967	430	2537					
* Huff Mary	4074	600	B. Biggs			60	90	35		185		24	4420	250	200	4870		397	4473	648	3825					
* Hutson Catharine C.	5292	440	J. Gallaway Jr.			36	8	10.60		54	60	15	670	100		770		60	710	102	608	10				
* Humey John M.	5728	1567	R. Means			19		3.50		22	50	22	490			490		44	446	64	382	10				
Same	4074	600	B. Biggs			1.50				1	50	33	50			50		4	46	6	40					
Same	4075	666 <sup>2</sup> / <sub>3</sub>	Same			17.50	30			37	50	26	950	150	150	1250		85	1165	168	997	30				
* Henderson R. M.	5728	1567	R. Means			14	14	12.50		40	50	23	910			910		81	829	120	709	20				
Same	5728	1567	Same					12.20		12	20	23	270			270		24	246	35	211	10				
* Keminger and Duran	5728	1567	R. Means			32	48	20		100		23	2270	400		2670		204	2466	357	2109	30				
* Anderson D. W.	3350	1037	E. Dower			25	41	6		72		33	2350			2350		211	2139	309	1430	30				
* Haley Patricia	3350	1037	E. Dower			17	4	12		28		33	920			920		82	838	121	717	10				
* Hawley Melissa	3350	1037	E. Dower			26	32	5.74		63	74	23	2080	200	100	2380		187	2193	317	1876	30				
* Hush B. B.	3350	1037	E. Dower			5	6	25		11	25	33	380	100		480		34	446	64	382					
* Huber Henry	4069	1000	E. Richman					5.37		5	37	27	140			140		12	128	18	110					
						770	60	929	46	509	74		2207	74		54570	3820	1600	59920	100	4932	60070	7972	271	66	420

55158

In Whose Name Assessed.	No. of Entry.	Original Quantity.	Original Proprietor.	Unincorporated Towns.	Foot Front.	No. of Acres of Land Classified.			Whole No. of Acres.	Value per Acre excluding Buildings.	Total Value of Lands, excluding Buildings.	Value of all Buildings.			Total Value of Lands and Buildings.	Amount Added or Deducted by Co. Board of Equalization.		Total Value as Equalized by Co. Board.	Amount Added or Deducted by State Board of Equalization.		Total Value as Equalized by State Board.	REMARKS.			
						Arable and Plow Land.	Meadow & Pasture Land.	Uncultivat'd and Wood Land.				Houses.	Mills.	Other Buildings.		Added Dollars.	Deducted Dollars.		Added Dollars.	Deducted Dollars.					
						Acres. H.	Acres. H.	Acres. H.				Dollars.	Dollars.	Dollars.		Dollars.	Dollars.		Dollars.	Dollars.					
Hall Williams	1913	500	T. Kenyon			12	20	8	35	28	870	100	50	1020	78	942	136	406	10						
Same	1913	500	Same			20	13		33	28	810			810	81	729	105	624	10						
Hinton Christopher	1913	500	T. Kenyon				22	47	26	75	580			580	52	528	76	452	10						
Hall George W.	1913	300	T. Kenyon			12	11		23	23	750			750	67	683	99	584	10						
Harrison James S.	5136	800	J. Pride			67	41	1250	120	50	4190		100	4290	377	3913	566	3347	30						
Harvey Melissa	3352	1087	E. Dovee			26	10	20	56	32	1780	200		1980	160	1820	263	1557	20						
Same	3352	800	Same			35	31	1550	51	50	2690			2690	242	2448	354	2094							
Heckel Maggie	4173	666 <sup>2</sup> / <sub>3</sub>	E. Rickman			9	4		13	23	290	150		440	26	414	60	354	10						
Hyland Harriett	4074	600	E. Biggs			34	54	15	103	24	2470	100	150	2720	223	2497	362	2135							
Hall Simon	1913	800	T. Kenyon			15	1	573	21	13	460	150		610	43	567	82	485	10						
Jarvis Emanuel	5136	500	J. Pride			60	128	4078	228	25	6350	800	300	7450	571	6879	997	5882	60						
Same	5136	800	Same			20	55	1040	85	40	2370	300	150	2820	213	2607	878	2229	30						
Same	4075	666 <sup>2</sup> / <sub>3</sub>	E. Biggs			60	45	2000	125	50	3230	200	100	3530	280	3250	471	2779	30						
Same	4075	666 <sup>2</sup> / <sub>3</sub>	Same				24	1525	39	25	980			980	88	892	129	763							
Johnson Jeremiah	3352	800	E. Dovee			10	26		12	62	380	100		480	34	446	64	382							
Johnson Elders	4073	666 <sup>2</sup> / <sub>3</sub>	E. Rickman					163	1	63	40			40	3	37	5	32							
Johnson Chilton	4073	666 <sup>2</sup> / <sub>3</sub>	E. Rickman			8	39	849	55	69	1260	100	100	1460	113	1347	195	1152	20						
Kradler Christian	5725	1567	R. Meaul			16	23	25	39	25	970	200		1170	87	1083	156	927	10						
Kuntz Christian	5725	1567	R. Meaul			22	30	22	54	25	1290	300	50	1640	116	1524	220	1304	10						
Kunkelmann Charles	5725	1567	R. Meaul			13		1550	28	50	420			420	37	383	55	328	10						
Krotts Henry	4066	750 <sup>2</sup> / <sub>3</sub>	J. Onston			30	91	30	151	27	4000	250	150	4400	36	4364	632	3732							
Krotts C. B.	4066	750 <sup>2</sup> / <sub>3</sub>	J. Onston			32	45	20	97	23	2660	300	150	3110	239	2871	416	2455	60						
Same	1913	800	T. Kenyon				12		12	25	300			300	27	273	39	234							
Kirkley Isaac & Jesse M.	5136	800	J. Pride			12	18		30	32	960	120		1070	85	985	142	843	10						
Kliber Philip	3352	800	E. Dovee			35	51	30	116	30	3960	150	150	4260	456	3804	551	3253	40						
Kyarter Clay	5500	540	R. Meaul			26	22		26	22	570			570	51	519	75	434	10						
Kantel John	4073	600	E. Rickman			36	23	20	99	33	3250	250	150	3650	292	3358	486	2872	20						
Kantel Peter	3352	800	E. Dovee			37	8	5	50	28	1390	200		1590	225	1365	197	1168	10						
Longlake Daniel	3352	800	E. Dovee					4825	48	25	1430			1430	128	1302	188	1114	20						
Lee Frances	5725	1567	R. Meaul				3		3	26	80			80	7	73	10	63							
Lee H. Addison	5390	666 <sup>2</sup> / <sub>3</sub>	R. Meaul			60	55	3150	146	50	2750	4000		4000	36	3964	574	3390	30						
Lee Henry P.	5390	666 <sup>2</sup> / <sub>3</sub>	R. Meaul			8	10		18	34	420	350	250	1020	37	983	142	841	10						
Same	4073	600	E. Rickman			22	38	1250	92	50	3240			3240	291	2949	427	2522							
Lee John M.	4073	600	E. Rickman			40	45	12	97	27	2600	350	200	3150	234	2916	422	2494							
Lee William S.	5390	666 <sup>2</sup> / <sub>3</sub>	R. Meaul				48	3	51	24	1210	450		1660	108	1552	224	1328	10						
Leuk David	3352	1087	E. Dovee			1	4	83	5	88	150			150	13	137	19	118							
						798	22	1026	50	402	307				2227	07	62370	5720	2050	67560	5156	64404	9317	55089	520

In Whose Name Assessed.	No. of Entry.	Original Quantity.	Original Proprietor.	Unincorporated Towns.	Feet Front.	No. of Acres of Land Classified.						Whole No. of Acres.	Value per Acre excluding Buildings.		Total Value of Lands, excluding Buildings.	Value of all Buildings.			Total Value of Lands and Buildings.	Amount Added or Deducted by Co. Board of Equalization.		Total Value as Equalized by Co. Board.	Amount Added or Deducted by State Board of Equalization.		Total Value as Equalized by State Board.	REMARKS.		
						Arable and Plow Land.		Meadow & Pasture Land.		Uncultivat'd and Wood Land.			Dolls.	Cts.		Dollars.	Houses.	Mills.		Other Buildings.	Added Dollars.		Deducted Dollars.	Added Dollars.			Deducted Dollars.	
						Acres.	H.	Acres.	H.	Acres.	H.																	
* Mr. Fadden Harrison	5138	666 2/3	J. Hill			80		87				237	50	28	6610	350		100	7010	594		6416	730		5486	10		
* Mrs. Fadden Elias + Emma	5392	642 2/3	Ch. Maund.			44						50		32	1580	150			1730	142		1588	230		1358	20		
* Morris William	5292 + 12395	440	J. Gallowsy Jr.			40		50				118	75	20	2820	550			2870	208		2662	345		2277	60		
* Morrison Hugh Jr.	5292 + 12395	440	J. Gallowsy Jr.			30		39	25			69	25	18	1220		150		1370	109		1261	182		1079	80		
* Same	5292 + 12395	440	Same									12		20	240				240	21		219	31		148			
* Same	5153	126	J. Mainfold			6						46		20	920				920	82		838	121		717			
* Same	Pack Lot	St. 5 Ohio State University Land										1	84	20	40				40	3		37	5		32			
* Same	4069	100	E. Richman			8		1				12		30	360				360	32		328	47		281			
* Morrison James	5153	126	J. Mainfold			80		22				92		20	1840				1840	165		1675	242		1433			
* Same	Pack Lot	St. 5 O. S. U. Land										56			20				20	1		19	2		17			
* Same	5292 + 12395	440	J. Gallowsy Jr.			3		17	75			20	75	15	300	100			400	27		373	54		319	10		
* Morrison James W.	5292 + 12395	440	J. Gallowsy Jr.			15		15				32		20	630		70		700	56		644	93		557	10		
* Miller Lewis	5136	300	J. Pridel			41		29				110	70	35	3840	250	100		4190	436		3754	543		3211	40		
* Martin Benjamin	4173	666 2/3	E. Richman			30		2				42	40	23	960	150	100		1210	86		1124	162		962	10		
* Moody C.	5725	1567	R. Meane			1						1		30	30				30	2		28	4		24			
* Mayer C. + Margaret	5140	433 1/3	R. C. Anderson			12		10	75			27	75	27	750				750	67		683	99		584			
* Mayer C. F.	5140	433 1/3	Same			6		30				46		26	1190	300	70		1560	107		1453	210		1243	10		
* Manning Isaac	3352	800	E. Doves			4		6				10		30	300				300	27		273	39		234			
* Miller Daniel	3354	1027	E. Doves					1				1																
* Same	4069	1000	E. Richman			10		10				20		30	590				590	53		537	77		460	10		
* Same	4069	1000	Same					12				12		30	360				360	32		328	47		281			
* Marriott W. H.	5503	540	R. Meane					20	30			20	25	20	400				400	36		364	52		312	10		
* Marriott Sinter + Clara	5513	540	R. Meane			23		10	34			33	34	20	660				660	59		691	87		514	10		
* Monlock J. J.	5416	500	H. Sawyer			40		27				87		25	2150				2150	193		1957	284		1675	30		
* Same	5416	500	Same					75				87	25	25	2210				2210	198		2012	291		1721	20		
* Moore Delinda	5503	540	R. Meane			36		52				96	50	20	2890	100	100		3090	433		2657	384		2273	10		
* Nelson Mary M.	5390	666 2/3	R. Meane					24				44	25	22	960				960	86		874	126		748	10		
* Nicks John M.	4069	1000	E. Richman			27		50				138	50	24	3270	200	70		3540	294		3246	470		2776	50		
* Nicks George	2256	1000	E. Doves			47		54				84	50	24	3000	300	100		3400	270		3130	453		2677	20		
* Same	2256	1000	Same									31	50															
* Sushoney Matilda E.	12314	90	H. Withers			8		26				46		20	920				920	82		838	121		717			
* Same	5292 + 12395	440	J. Gallowsy Jr.			9						9		20	170	200			370	15		355	51		304	10		
* Schroeder A + J.	5725	1567	R. Meane			31		44				92	50	24	2150	100			2250	193		2057	298		1759	20		
* Schroll J. K.	5292 + 12395	440	J. Gallowsy Jr.			6						6		20	110				110	9		101	14		87	10		
* Same	12314	90	H. Withers			9		6				19		20	380				380	34		346	50		296			
						116		721	32	182	75	1709	07		43370	2700	860		46780	4152		42778	6187		36596	440		



In Whose Name Assessed.	No. of Entry.	Original Quantity.	Original Proprietor.	Unincorporated Towns.	Fect Front.	No. of Acres of Land Classified.			Whole No. of Acres.	Value per Acre excluding Buildings.	Total Value of Lands, excluding Buildings.	Value of all Buildings.			Total Value of Lands and Buildings.	Amount Added or Deducted by Co. Board of Equalization.		Total Value as Equalized by Co. Board.	Amount Added or Deducted by State Board of Equalization.		Total Value as Equalized by State Board.	REMARKS.			
						Acres.	H.	Acres.				H.	Acres.	H.		Houses.	Mills.		Other Buildings.	Added Dollars.			Deducted Dollars.	Added Dollars.	Deducted Dollars.
Reynolds J. W.	5728	1567	R. Meane					25	80	20				20	1	19		2	17						
Reed William	4074	600	B. Bigge				40	72	1250	127	50	27	3340	250	200	3740	300	3440	498	2942	80				
Reed George	4074	600	B. Bigge				10	25	933	46	35	23	1020	150		1170	91	1079	156	923					
Richardson Sarah	4075	666 2/3	B. Bigge				28	36	16	80		26	2060	200	100	2360	185	2175	314	1861	20				
Rodgers Joseph C.	3350	1087	E. Douse				25	19	1887	62	87	28	1750		100	1850	157	1693	245	1448	10				
Rogers J. S.	3350	1087	E. Douse				28	48 10		76	10	28	2100	200	100	2400	189	2211	320	1891	80				
Rufenight Robert	5140	433 1/3	R. C. Anderson				19	56		75		25	1880	350	150	2380	169	2211	320	1891					
Same	3352	800	E. Douse				12	16	525	33	25	30	1090	200		1290	98	1192	172	1020	10				
Same	3352	800	Same				17	3	450	24	50	35	850			850	76	774	112	662	10				
Rufenight Philip	3352	800	E. Douse				45	52	45	142		25	4920	250	100	6270	442	4828	700	4128	40				
Same	3352	800	Same				3 25			3 25		35	110			110	9	101	14	87					
Rodgers William C.	3350	1087	E. Douse					1 56		1 56		33	50			50	4	46	6	40					
Ruhl George O.	2256	1000	R. Meane						12 50	12 50		25	310			310	27	283	41	242					
Reed Susan	4073	666 2/3	E. Rickman					17 75		17 75		23	400			400	36	364	52	312	10				
Schneider George C.	5140	433 1/3	E. Rickman				44	78	40	162		26	4190	450	200	4840	377	4463	646	3817	20				
Schneider John S.	3350	1087	E. Douse				60	106	40 62	206	62	33	6760	250	200	7210	608	6602	957	5645	60				
Same	3350	1087	Same				40	45	15	100		35	3470			3470	312	3158	456	2702	30				
Schneider John C.	3350	1087	E. Douse				50	57	45	152		33	4990	400	100	5490	449	5041	730	4311	30				
Schneider George Jr.	2256	1000	E. Douse				25	31 14		56 14		36	2000	550	100	2650	180	2470	358	2112	20				
Schneider Casper S.	2258	1000	E. Douse				44	66	38 50	148	58	30	4410	250	100	4760	396	4364	632	3732	30				
Shalips John P.	2256	1000	E. Douse				26	23	15	64		24	1540	100	70	1710	138	1572	227	1345					
Spitts B. H.	4073	666 2/3	E. Rickman				5			5		25	130			130	11	119	17	102					
Shalips John Frederick	2256	1000	E. Douse				39	26	18 25	83	25	25	2060		100	2160	185	1975	285	1690	20				
Shalips Richard	2256	1000	E. Douse				50	14 25	42	106	25	23	2450			2450	220	2230	323	1987					
Same	2254	1000	Same				20	22		42		23	970			970	87	883	128	755					
Shack Sarah	3352	500	E. Douse				45	64	20 68	129	28	32	4080			4080	367	3713	537	3176	20				
Staley Isaac M.	5728	1567	R. Meane				31	8	4 37	40	37	25	990			990	89	901	130	771	10				
Staley Catharine	4173	500	T. Kenyon				8			8		22	180			180	16	164	23	141					
Staley Ross Jane	4074	600	B. Bigge				20	50	10	80		27	2100	350	200	2650	189	2461	356	2105	60				
Smith J. W.	3350 + 3352	1887	E. Douse				1	2		3		27	80			80	7	73	10	63					
Stewart John H.	4072	600	E. Rickman				75	22	25 75	132	50	30	2060			2060	900	356	3604	522	3082	20			
Same	4072	600	Same				14	6		20		30	600			600	54	546	79	467					
Southard John D.	4073	666 2/3	E. Rickman				40	17	25	82		25	2010	200	100	2310	189	2121	307	1814	40				
Same	4073	666 2/3	Same					51	13 25	64	25	25	1590		100	1690	143	1547	224	1323	20				
Same	4066	750 2/3	J. Ostor				35	125	8 75	168	75	25	4170	200	300	4670	375	4295	622	3673	50				
Strong Annie	12020	44	J. Salloway				21	16	7	44		23	990			990	89	901	130	771	20				
Schmartzkopf George	4069	1000	E. Rickman				30	40	22	92		24	2190	100	150	2440	197	2243	324	1919	20				
Shlips George	2256	1000	E. Douse				22	10	8	40		24	960		100	1060	86	974	141	833					
Shaw Emily J.	5136	500	J. Pride				48 30			43	30	36	1520			1520	136	1384	200	1184					
Shaver Adam	4069	1000	E. Rickman				5	75		5	75	40	220	200		420	19	401	58	343	10				
										102655	122390	53187													
										2780	22		7760	4600		2570	54780 + 900	705978621		11384	67247	620			

In Whose Name Assessed.	No. of Entry.	Original Quantity.	Original Proprietor.	Unincorporated Towns.	Feet Front.	No. of Acres of Land Classified.			Whole No. of Acres.	Value per Acre excluding Buildings.	Total Value of Lands, excluding Buildings.	Value of all Buildings.			Total Value of Lands and Buildings.	Amount Added or Deducted by Co. Board of Equalization.		Total Value as Equalized by Co. Board.	Amount Added or Deducted by State Board of Equalization.		Total Value as Equalized by State Board.	REMARKS.
						Arable and Plow Land.	Meadow & Pasture Land.	Uncultivat'd and Wood Land.				Houses.	Mills.	Other Buildings.		Added Dollars.	Deducted Dollars.		Added Dollars.	Deducted Dollars.		
						Acres.	H.	Acres.				H.	Acres.	H.		Dollars.	Cts.		Dollars.	Dollars.		
State of Ohio (Elyza Tombs)	5738	666 2/3	J. Hill			75	112	50 50	237	52	25	5710	400		6310	531	5779	437	4942	20		
Same (John V. Moore)	5222+12398	440	J. Gallaway Jr.				20		30	18	530			530	47	483	70	413	10	200		
Same (W. Westfall)	5728	1567	P. Means			20			20	18	350			350	31	319	46	263	10			
Same (Richard O'Brien)	5728	1567	P. Means			17		8 13	25	13	23	570	100		670	51	619	89	530	10		
Turner Valerius	3350	1087	E. Dowce			10			10	35	350			350	31	319	46	263				
Turner J. W.	3350	1087	E. Dowce			2	22 1/2		24	52	13	800			900	72	728	105	623	10		
Turner George H.	4173	666 2/3	E. Richman			12	35	10 50	57	50	23	1310	150	100	1560	117	1443	208	1235	10		
Same	4073	666 2/3	Same			20	46	15	81	23	1840	200	50	2090	165	1925	278	1647	20			
Same	4073	666 2/3	Same				24 75		24	75	25	610			610	54	556	80	476	10		
Turner Hudson	4173	666 2/3	E. Richman			27	28 69		55	69	22	1220			1220	109	1111	160	951	10	650	
Turner Edmund	4074	600	B. Bigge			40	40		80	26	2040	100	200	2340	183	2157	312	1845	40	200		
Turner Thomas	4174	600	B. Bigge			30	10	10	50	25	1230			1230	110	1120	162	968	20			
Same	4166	757 2/3	J. Oulton			30	64	6	90	27	2310	200	150	2660	207	2453	355	2098	20			
Turner Richard	4166	757 2/3	J. Oulton			9	34	47	90	26	2320			2320	208	2112	305	1807	20			
Trapp George	4169	1000	E. Richman			15	27	8	50	28	1380	250	100	1730	124	1606	233	1373	20			
Taylor John C.	5728	1567	P. Means			40	8	6	54	23	1240			1240	111	1129	163	966	10			
Vanderay Philips	5222+12398	440	J. Gallaway Jr.			70	16	15 50	101	50	25	2460	250	150	2860	221	2639	389	2257	20		
Same	12314	90	W. Wittke					29	29	23	670			670	60	610	89	522				
Same	5053	126	P. Mansfield				5 50		5	50	22	120			120	10	110	15	95			
Same	4109	1000	E. Richman				9 28		9	28	23	210			210	18	192	27	165			
Vorath John	4109	1000	E. Richman			27	17	5 50	49	50	23	1110	250	100	1460	99	1561	226	1335	20		
Wittlake Josiah	5392	642	P. Means			63	78	100	246	28	6330	250	200	7280	614	6666	966	5700	60			
Same	3353	500	E. Dowce			34	50	80 00	169	30	26	4360			4360	392	3968	575	3393	40		
Same	5392	642	P. Means			35	41 70		76	70	23	2120	400	200	2720	190	2530	366	2164	20		
Wittlake S. + H. A.	5390	666 2/3	P. Means			16	84	20	125	22	2850	250	200	3250	252	2898	420	2478	20			
Means Lydia	3256	1000	E. Dowce			1			1	40	40			40	3	37	5	32				
Means John	2256	1000	E. Dowce			55	53	25 86	733	86	28	3720	350	150	4220	334	3886	562	3324	20		
Meansman Sam	2256	1000	E. Dowce			55	11		66	22	1450	100	70	1620	131	1489	215	1274				
Same	2254	1000	Same			23	13	20	56	22	1230			1230	110	1120	162	968				
Meansman Adam	4069	1000	E. Richman			5	4		9	15	130			130	11	119	17	102				
Hoff George M + Barbara	4069	1000	E. Richman				9		9	22	200			200	18	182	26	156				
Hill James H.	4069	1000	E. Richman			8	6 30		14	30	27	380			380	34	346	50	296	10		
Wilbur Amette	5136	800	J. Pride			26	18	50	94	30	2760			2760	248	2512	363	2149	60			
Wilbur George	3354+4066	1537 2/3	Dowce + Oulton				30 12		30	12	30	390			390	80	810	117	693	10		
Webb Luther	3350	1087	E. Dowce			3			3	33	100	100		200	9	191	27	164				
						772 00	932 86	515 29	2221 13			55590	2350	1670	6060	4855	55725	8058	47667	620	111	



Assessment of Real Property in Marysville School District

Paris Township Union County, Ohio, for the Year 1890.

In Whose Name Assessed.	No. of Entry.	Original Quantity.	Original Proprietor.	Unincorporated Towns.	Feet Front.	No. of Acres of Land Classified.			Whole No. of Acres.	Value per Acre excluding Buildings.	Total Value of Lands, excluding Buildings.	Value of all Buildings.			Total Value of Lands and Buildings.	Amount Added or Deducted by Co. Board of Equalization.		Total Value as Equalized by Co. Board.	Amount Added or Deducted by State Board of Equalization.		Total Value as Equalized by State Board.	REMARKS.
						Arable and Plow Land.	Meadow & Pasture Land.	Uncultivated and Wood Land.				House.	Mills.	Other Buildings.		Added Dollars.	Deducted Dollars.		Added Dollars.	Deducted Dollars.		
						Acres. H.	Acres. H.	Acres. H.				Dollars.	Dollars.	Dollars.		Dollars.	Dollars.		Dollars.	Dollars.		
Aminia Cordelia	4066	750 3/4	J. Ouston	Marysville	Farm	8	2 7/8		5 7/8	30	170	250	50	470	15	455	65	390				
Bucher George	3351	1087	E. Dorer	Marysville	Farm	16	24	1 50	41 00	40	1600	450	100	2150	144	2006	291	1715	60			
Bryd Edward J.	3354	1087	E. Dorer	Same			1		1	100	100			200	9	191	27	164				
Buffington T. V.	3354	1087	E. Dorer	Same			2		2	50	100			100	9	91	13	78				
B. W. Robert	3353	800	E. Dorer	Same			2		2	40	80	200	70	350	7	343	49	294				
Clement J. H.	3354	1087	E. Dorer	Marysville	Farm		14	5 40	14 40	36	680			680	61	619	89	530	20			
Clement Sallis	3354	1087	E. Dorer	Same	same		14	5 40	14 40	36	680			680	61	619	89	530	20			
Clement David S.	3354	1087	E. Dorer	Same	same		14	5 40	14 40	36	680			680	61	619	89	530	20			
Clemens George	3351	1087	E. Dorer	Same	Farm		10		10	33	320			320	28	292	42	250	10			
Crist Henry	4066	750 3/4	J. Ouston	Same	Farm	4 80			4 80	30	130			130	11	119	17	102	10			
Curtis George W.	3353	800	E. Dorer	Same			75			75	40			40	3	37	5	32				
Cross George P.	3354	1087	E. Dorer	Same			4		4	50	190			190	17	173	25	148	10			
Cook Mattie C.	3354	1087	E. Dorer	Same				75		75	100	250	50	400	9	391	56	335				
Same	3354	1087	Same	Same				3 7/8	3 7/8	50	180			180	16	164	23	141	10			
Corder Elizabeth	3354	1087	E. Dorer	Same	Farm	8	6	1	10	30	290			290	26	264	38	226	10			
Jonathan Ellen	3351	1087	E. Dorer	Marysville		1	1		2	40	80	100		180	7	173	25	148				
Daum John Peter	3354	1087	E. Dorer	Same				80	80		80	100	50	220	7	223	32	191				
Deapel Cynthia W.	3354	1087	E. Dorer	Same				50	50		40	100		140	3	137	19	118				
Emus Wiley	3351	1087	E. Dorer	Marysville	Farm	3	9 18		12 15	33	400	100		500	36	464	67	397				
Fox George A.	3351	1087	E. Dorer	Marysville	Farm	20	6 75		26 75	35	930	350	100	1380	83	1297	188	1109	10			
Same	3351	1087	Same	Same	same		6	7	13	35	450			450	41	409	69	350	10			
Freeman Anna M.	4066	750 3/4	J. Ouston	Same	Farm	3	5 70		8 70	35	290	100		390	26	364	52	312	20			
Fullington W. C. & W. H. Wain	4066 + 3354	1837 3/4	Ouston & Dorer	Same	Farm	8	89	5 70	112 70	80	3290			3290	296	2994	433	2561	100			
Helson Wm L.	3351	1087	E. Dorer	Marysville	Farm	6			6	40	230	200	50	480	20	460	66	394	10			
Haley Patrick	3351	1087	E. Dorer	Marysville	Farm	7 50	7		14 50	35	500			500	45	455	65	390	10			
Haley Sarah & Gregory	3351	1087	E. Dorer	Same	Farm	28	38	40 75	126 75	35	3710			3710	333	3377	489	2886	30			
Huber Henry	3351 + 3354	2174	E. Dorer	Same	Farm			4 10	4 10	35	130			130	11	119	17	102	10			
Henderson R. W.	3354 + 4066	1837 3/4	Dorer & Ouston	Same	Farm			4 50	4 50	33	140			140	12	128	18	110	10			
Krickbaum J. Adam	3351	1087	E. Dorer	Marysville				4 73	4 73	35	160	100		260	14	246	35	211	10			
						106 05	273 48	72 90	451 73		15770	2400	170	18640	1411	17229	2483	14746	360			

In Whose Name Assessed.	No. of Entry.	Original Quantity.	Original Proprietor.	Unincorporated Towns.	Feet Front.	No. of Acres of Land Classified.						Whole No. of Acres.	Value per Acre excluding Buildings.	Total Value of Lands, excluding Buildings.	Value of all Buildings.			Total Value of Lands and Buildings.	Amount Added or Deducted by Co. Board of Equalization.		Total Value as Equalized by Co. Board.	Amount Added or Deducted by State Board of Equalization.		Total Value as Equalized by State Board.	REMARKS.
						Arable and Plow Land.	Meadow & Pasture Land.	Uncultivated and Wood Land.	Houses.	Mills.	Other Buildings.				Added Dollars.	Deducted Dollars.	Added Dollars.		Deducted Dollars.						
Longhake Levi L.	3351	1887	E. Dwyer	Marysville							9	73	40	400				400	36	364	52	312	360		
Longhake Daniel	3351	1887	E. Dwyer	Same	Farm	30	59	2			91	30	2700	200	150	3050	243	2807	407	2400	30				
Same	3353	800	Same	Same	Same	100	50	52			156	35	5400			5400	486	4914	711	4203	30				
Longhake W. H.	3351	1887	E. Dwyer	Same	Farm	2	7	25			9	25	35	310	200	50	560	27	533	77	456	10			
Leggett Luther	3354	1887	E. Dwyer	Same			4				4	50	190			190	17	173	25	148	10				
Mrs. Fadden Julia S.	3351	1887	E. Dwyer	Marysville	Farm	16	10	75			26	75	40	1870			1870	187	883	128	755				
Same	3351	1887	Same	Same	Farm	12	3	60			15	60	40	630			630	56	574	83	491				
Mrs. Curdy W. J.	3354	1887	E. Dwyer	Same	Farm	19	27	15	50		61	50	33	2020	100	50	2170	181	1989	289	1700	10			
Model John A.	3351	1887	E. Dwyer	Marysville	Farm						8	48	25	210			210	18	192	27	165				
Same	3351	1887	Same	Same			4	75			4	75	35	160			160	14	146	21	125	10			
Miles Daniel	3354	1887	E. Dwyer	Same	Farm			40			40		30			30	2	28	4	27					
Moran David & Belvida	3351	1887	E. Dwyer	Same	No front			2	13		2	13	100	210			210	18	192	27	165				
Mayes C. D. & J. W.	3351	1887	E. Dwyer	Same				79			79		80	100			180	7	173	25	148				
Mathews Mary A.	3354	1887	E. Dwyer	Same		4	4				8	50	380			380	34	346	50	296	20				
Neal Margaret	3353	800	E. Dwyer	Marysville	Farm	7	7	25			14	25	37	500	150	50	700	45	655	94	561	10			
Oppelt John	3351	1887	E. Dwyer	Marysville	Farm	48	42	1	25		91	25	35	3170	600	250	3970	285	3685	533	3152	30			
Same	3351	1887	Same	Same	Same			8	62		8	62	37	310			310	27	283	41	242	10			
Parthemon Emma	3354	1887	E. Dwyer	Marysville	Farm		4	4			8	36	280			280	25	255	36	219	15				
Parthemon Joseph	3354	1887	E. Dwyer	Same			1	1			2	40	70	100			170	6	164	23	141	10			
Pice C. A.	4066	760 2/3	J. Crutson	Same			30				30		30	150			180	2	178	25	153				
Purdell Laura C.	3351	1887	E. Dwyer	Marysville		20	5	87			25	87	35	900			900	81	819	118	701	10			
Rodgers Nancy	3351	1887	E. Dwyer	Same				8	75		8	75	40	140			140	12	128	18	110	10			
Robinson James W.	3354	1887	E. Dwyer	Same		30	124	20			174	35	7150			7150	643	6507	943	5564	60				
Same	3354	1887	Same	Same			25	7			32	38													
Robinson Mattie A.	3351	1887	E. Dwyer	Same			2	25			2	25	40	90			90	8	82	11	71				
Roney J. H. & W. G. Scott	3354	1887	E. Dwyer	Same			16				16	50	780			780	70	710	102	608	24				
Same	3354	1887	Same	Same			4				4	50	200			200	18	182	26	156					
Ruhl George C.	3351	1887	E. Dwyer	Same		25	38				63	38	2040	100	50	2190	183	2007	291	1716	40				
Same	2256	1887	Same	Same			58				68	28	1620			1620	145	1475	218	1262					

31725 52717 3600 70092 30870 1700 550 33320 287630444 4410 26044 200

In Whose Name Assessed.	No. of Entry.	Original Quantity.	Original Proprietor.	Unincorporated Towns.	Feet Front.	No. of Acres of Land Classified.						Whole No. of Acres.	Value per Acre excluding Buildings.	Total Value of Lands, excluding Buildings.	Value of all Buildings.			Total Value of Lands and Buildings.	Amount Added or Deducted by Co. Board of Equalization.		Total Value as Equalized by Co. Board.	Amount Added or Deducted by State Board of Equalization.		Total Value as Equalized by State Board.	REMARKS.
						Arable and Plow Land.		Meadow & Pasture Land.		Uncultivat'd and Wood Land.					Houses.	Mills.	Other Buildings.		Added Dollars.	Deducted Dollars.		Added Dollars.	Deducted Dollars.		
						Acres.	H.	Acres.	H.	Acres.	H.														
Spartan Alice M.	3351	1087	E. Dower	Marysville		35		14	78			49	75	40	1990			1990	179	1811	262	1549	750		
Snyder Adam	3354	1087	E. Dower	Same		3		3	25			6	25	40	250			250	22	228	33	195			
Spanner C. J.	3351+3354	2174	E. Dower	Same				2	25			2	25	40	90			90	8	82	11	71	10		
Smith Sarah J.	4066	750 3/8	J. Orston	Same		3						3	33		100			100	9	91	13	78			
Smith Andrew	3351	1087	E. Dower	Same		2	41	2				4	41	33	150			150	13	137	14	118			
Schneider John S.	3351	1087	E. Dower	Same				7				7	37		250			250	22	228	33	195	10		
State of Ohio (Childs' Amdt)	3351	1087	E. Dower	Marysville				40		14	50	54	50	35	1880			1880	169	1711	247	1464	20		
Same (Edz's Amdt)	3354	1087	E. Dower	Same				2	25			2	25	30	60			60	5	55	7	48			
Turner Volonius W. H.	3351	1087	E. Dower	Marysville		7		28	13			35	13	40	1340	4		1340	120	1220	176	1044	60		
Tilton James W.	3354	1087	E. Dower	Same				1	38			1	38	50	60			60	5	55	7	48			
Thompson C. P.	3353	800	E. Dower	Same		26	75					26	75	55	920			920	82	838	121	717	20		
Union Co. Ag'l Society	3351+3353	1887	E. Dower	Marysville				50				50	40		1980		1200	3180	178	3002	435	2567	20		
Vaughan H. M.	3353	800	E. Dower	Marysville		2		3				5	40		190	300		490	17	473	64	405	10		
Webbidge Laura T.	3351+3354	2174	E. Dower	Same				2				2	45		80			80	7	73	10	63	10		
Webb William	3351+3354	2174	E. Dower	Same		6	50	6				12	50	40	480			480	43	437	63	274	20		
Webb George	3354	1087	E. Dower	Same				68		29		97	82		3080	350	250	3680	2773	403	493	2910	20		
Same	3354	1087	Same	Same				2				2	37		50			50	4	46	6	40	20		
Woodbury James	3354	1087	E. Dower	Same		35		35		8	75	78	75	28	2180	150		2280	196	2084	301	1783	20		
Weller Thomas	3354	1087	E. Dower	Same				64		6	70	70	70	38	2640	100	250	2940	237	2703	391	2412	40		
Woodburn R. L.	3353	800	E. Dower	Same				35				35	32		1070	150		1240	98	1142	165	977	20		
Wood Hylas	3351	1087	E. Dower	Same		20		22		6	60	48	60	36	1640	100	50	1790	147	1643	237	1406	10		
Weidman Mary	3351	1087	E. Dower	Same		1		15	12			16	12	33	610	350	180	1060	54	1006	146	860	20		
Weidman Conrad	3351	1087	E. Dower	Same				3	40			3	40	40	140			140	12	128	18	110			
Same	3351	1087	E. Dower	Same				75				75			40			40	3	37	5	32			
Weidman Theodore	3351	1087	E. Dower	Same				80				80			30			30	2	28	4	24			
Zimmer J. H. (Estate)	3353	800	E. Dower	Marysville		10		35	32			45	32	31	1410			1410	126	1284	185	1099	40		
Total for School (Part)						152	71	441	77	66	55	660	34		2270	1400	1950	2570	2035	23945	3456	20489	380		
Average P & in Sch. Dist.			Land			576	71	1342	53	193	75	2012	27		68170	5300	2520	77940	6322	71618		1120			
" " " " " "			Land & Buildings																						

17.27  
16.12  
1.15









In Whose Name Assessed.	No. of Entry.	Original Quantity.	Street	Feet Front.	No. of Acres of Land Classified.						Whole No. of Acres.	Value per Acre excluding Buildings.	Total Value of Lands, excluding Buildings.	Value of all Buildings.			Total Value of Lands and Buildings.	Amount Added or Deducted by Co. Board of Equalization.		Total Value as Equalized by Co. Board.	Amount Added or Deducted by State Board of Equalization.		Total Value as Equalized by State Board.	REMARKS.
					Arable and Plow Land.		Meadow & Pasture Land.		Uncultivated and Wood Land.					House.	Mills.	Other Buildings.		Added Dollars.	Deducted Dollars.		Added Dollars.	Deducted Dollars.		
					Acres.	H.	Acres.	H.	Acres.	H.				Dollars.	Dollars.	Dollars.		Dollars.	Dollars.		Dollars.	Dollars.		
Mayo Charles	3354	1087	Miford									140	150		290			21	267		39	230		
Moore David & Belinda	3354	1087	Main	200								210	400		610			31	579		83	496		
Malin Charity & Co.	3357 & 3354	2174	Stewart Ad. Lot-1 <sup>part 2</sup>	97								480	300		780			72	708		102	606		
same	3354	1087	same <sup>part</sup> Lot-2	50								250	200		450			37	413		59	354		
same	3357 & 3354	2174	same <sup>part</sup> Lot-12	50								200	350		550			30	520		75	445		
same	3357 & 3354	2174	same <sup>part</sup> Lot-13	48								350	300		650			52	598		96	512		
Mills Eliza	3354	1087	Fifth	66								180	250		430			27	403		58	345		
Mills Lewis	3354	1087	Fifth	219								350	400		750			52	698		101	597		
Marsh Samuel	3354	1087	no front									30			30			4	26		3	23		
same	3354	1087	Cedar	farm lands								140			140			12	128		18	110		
same	3351	1087	Sycamore	farm lands								250			250			22	228		33	195		
same	3354	1087	Stewart Ad. Lot-3 & 4	Fourth	135							680	600	50	1330			102	1228		177	1051		
Murray A. S.	3354	1087	Sixth	315	Farm lands							280			280			25	255		36	219		
Morse A. V.	3357 & 3354	2174	London	366								300	100		400			45	355		51	304		
Morse Joseph	3351	1087	Chestnut	farm lands								450	350	100	900			40	860		124	736		
Moser John A.	3351	1087	Cherry	farm lands								250	300		550			22	528		76	452		
same	3351	1087	Cherry	farm lands								180			180			11	119		17	102		
March Elizabeth J. E.	3354	1087	Fifth	132								400	400	50	850			60	790		114	676		
Mulford Helen B.	3354	1087	Fourth	56 50								200	350		550			30	520		75	445		
Mulford David	3351	1087	Third	80								160	600		760			24	736		106	630		
Money Belinda	3357	1087	Delaware	82								250	400		650			37	613		88	525	82 x 124 feet	
Mitchell Harriet	3357 & 3354	2174	London	farm lands								400			400			36	364		52	312		
Mitchell Isabel	3354	1087	Cherry	330								500			500			75	425		61	364		
Merchant Etta B.	3351	1087	Fourth	78 08								220	200		420			33	387		56	331		
Mullen Madison M.	3354	1087	Maple	50								200	350		550			30	520		75	445		
Marks Alphonse & C. H. Gibson	3354	1087	Miford	66 50								80	350		430			12	368		53	315		
Morgridge A. S.	3354	1087	Fifth	85								640	500	50	1190	100		66	1224		176	1048		
Neibler John & Amadora	3351	1087	Cherry	81								240	150		390			36	354		86	318		
Nette Catharine	3354	1087	Fourth	120								360	480	50	890			54	806		116	690		
Oppelle Henry	3351	1087	Fourth	66								200	150		350			30	320		46	274		
Peacock C. D. & Sons	3351	1087	Coranalls Mills	Main	225 50							200	5000		5200			30	5170		749	4421		
Poston John L.	3354	1087	Stewart Ad. Lots 10 & 11	Third	135							340	450		990			81	909		131	778		
same	3354	1087	same 15	Third	70							280	300		580			42	538		78	460		
same	3357 & 3354	2174	same 14 & 15	Third	70							280	350		630			42	588		85	503		
Patterson Robert	3354	1087	Fourth	51								200	280		480			30	370		53	317		
											63 05	10 020	8950	5000	300	24170	100	1353	22,917		3278	19639		



In Whose Name Assessed.	No. of Entry.	Original Quantity.	DESCRIPTION OF PROPERTY.	Street	Foot Front.	No. of Acres of Land Classified.			Whole No. of Acres.	Value per Acre excluding Buildings.	Total Value of Lands, excluding Buildings.	Value of all Buildings.			Total Value of Lands and Buildings.	Amount Added or Deducted by Co. Board of Equalization.		Total Value as Equalized by Co. Board.	Amount Added or Deducted by State Board of Equalization.		Total Value as Equalized by State Board.	REMARKS.
						Arable and Plow Land.	Meadow & Pasture Land.	Uncultivated and Wood Land.				Houses.	Mills.	Other Buildings.		Added Dollars.	Deducted Dollars.		Added Dollars.	Deducted Dollars.		
						Acres. H.	Acres. H.	Acres. H.				Dollars.	Dollars.	Dollars.		Dollars.	Dollars.		Dollars.			
<i>Spearsman Ella</i>	3357	2174	<i>part of O.L. 187</i>	<i>Fourth</i>	36				12	180	200		380	27	353		51	307				
<i>Staley Mary</i>	3357	1087		<i>Seventh</i>	<i>farm lands</i>				5	250			250	22	228		33	195				
<i>Shaner W. E. &amp; S. M.</i>	3357	1087		<i>Fifth</i>	63 50				25	320	400		720	48	672		77	575				
<i>Smart Alice M.</i>	3357	1087		<i>Main</i>	540				7	100	700		700	105	595		86	509				
<i>same</i>	3357	1087		<i>Main</i>	<i>farm lands</i>				4 60	100	460		460	41	419		60	359				
<i>Stensbury Rebecca J.</i>	3357	1087		<i>Fifth</i>	66				25	150	150		300	22	278		40	238				
<i>Southard J. D. &amp; S. M.</i>	3357	1087		<i>Fifth</i>	266 67				4 33	650	1600		2150	97	2053		297	1756				
<i>Snodgrass Elenor</i>	3357	474		<i>Maple</i>	264				1 50	150			150	22	128		14	110				
<i>Snodgrass Louisa</i>	3357	1087		<i>Third</i>	42				25	100	250		350	15	335		48	287				
<i>Smith Andrew</i>	3357	1087		<i>---</i>	66				25	100	100		200	15	185		26	159				
<i>State of Ohio</i>																						
<i>same (A. A. Alexander)</i>	3357	1087		<i>Main</i>	132				1	100	300		400	15	385		53	330				
<i>same (A. B. Robinson)</i>	3357	2274		<i>Maple</i>	132				50	150	250		400	22	378		54	324	<i>Wm. Lightenizer</i>			
<i>same (Laura M. Wood)</i>	3357	1087		<i>London</i>	57 75				34	170	250	50	470	25	445		64	381				
<i>same (W. J. A. Harbert)</i>	3357	1087	<i>Living stable</i>	<i>Main</i>	94 50				50	470		1000	1470	70	1400		203	1197				
<i>same (C. L. Lee)</i>	3357	1087		<i>Sixth</i>	108				41	160			160	24	136		19	117				
<i>same (Wm. P. Phelps)</i>	3357	1087		<i>Seventh</i>	70				25	300			300	45	255		36	219				
<i>same (Amanda Lightenizer)</i>	3357	1087		<i>Third</i>	42				25	100	300	100	500	15	485		70	415				
<i>same (P. B. Cole)</i>	3357	1087		<i>Main</i>	130				3	300			300	45	255		36	219				
<i>same (same)</i>	3357	1087		<i>Main</i>	220				2 13	440	250		690	66	624		90	534				
<i>Thompson N. P.</i>	3357	1087		<i>---</i>	56				43	100			100	15	85		12	73				
<i>Taylor Susan F.</i>	3357	1087		<i>Fifth</i>	66				25	330	300		630	44	581		84	497				
<i>Taylor F. M.</i>	3357	1087		<i>Maple</i>	<i>farm lands</i>				7 51	400	350	150	900	36	864		125	739				
<i>Taylor Alice M.</i>	3357	1087		<i>---</i>	<i>North lands</i>				2 50	100			100	9	91		13	78				
<i>Torrence A. W. &amp; Jane</i>	3357	1087		<i>Fifth</i>	74				25	200	300		500	30	470		68	402				
<i>Turner V. &amp; wife</i>	3357	1087		<i>Delaware &amp; Newton</i>	<i>farm lands</i>				2 25	500	300	200	1000	45	955		138	817				
<i>Turner E. B.</i>	3357	1087		<i>Fifth</i>	55				20	280	400		680	42	638		92	546				
<i>same</i>	3357	1087		<i>Fourth</i>	35				13	100			100	15	85		12	73	<i>next to Mass...</i>			
<i>Turner E. B. &amp; M. C.</i>	3357	1087		<i>Fourth</i>	47				17	150			150	22	128		18	110	<i>next to Wilson</i>			
<i>Thompson Ellen P.</i>	3357	1087		<i>Third</i>	71				2	300	500		800	45	755		109	646				
<i>Tilton James W.</i>	3357	1087		<i>Main</i>	146				60	100			100	15	85		12	73				
<i>same</i>	3357	1087		<i>Main</i>	<i>farm lands</i>				6 50	490			490	44	446		64	382				
<i>same</i>	3357	1087		<i>---</i>	<i>North</i>				18	10			10	1	9		1	8				
<i>same</i>	3357	1087		<i>Fourth</i>	56 50				37	200	250		450	30	420		60	360				
<i>Laughan Rosaltha</i>	3357	1087		<i>Main</i>	<i>farm lands</i>				3 12	300	250		550	27	523		70	448				
<i>Volbury Howard</i>	3357	1087		<i>Seventh</i>	55				20	280	300		580	42	538		78	460				
									57 39	9090	6900	1500	17490	1208	16282		2347	13938				

In Whose Name Assessed.	No. of Entry.	Original Quantity.	Street	Feet Front.	No. of Acres of Land Classified.			Whole No. of Acres.	Value per Acre excluding Buildings.	Total Value of Lands, excluding Buildings.	Value of all Buildings.			Total Value of Lands and Buildings.	Amount Added or Deducted by Co. Board of Equalization.	Total Value as Equalized by Co. Board.	Amount Added or Deducted by State Board of Equalization.	Total Value as Equalized by State Board.	REMARKS.	
					Arable and Plow Land.	Meadow & Pasture Land.	Uncultivated and Wood Land.				Houses.	Mills.	Other Buildings.							
					Acres.	H.	Acres.				H.	Acres.	H.							Dollars.
Wagner Conrad	3357	1087	Ninth	16 50				22	40				40		6	34		4	30	
Wheatworth William	3357	1087	London	82 50				50	240	100			340		36	304		47	260	
Wiley Emma B.	3357	1087	Fifth	100				38	500	500	50		1050		75	975		141	434	
Wilder Thomas	3357	1087	Highford	Farm Lands				11	850	850			900		49	851		123	728	
same	3357	1087	same	Farm Lands				8	450				400		36	364		52	312	
Wilder Amette	3357	1087	Fifth	66				83	500	400	50		950		75	875		126	749	
Wilder George	3357	1087	Spruce	Farm Lands				5 50	230				230		20	210		30	140	
Wharton Mary J.	3357	1087	Fourth	50				25	150	150			300		22	278		40	238	
Woodburn L. B.	3357	1087	Behring	Farm Lands				7 75	240				340		30	310		44	266	
Woodburn L. L.	3357	1087	Fifth	52				20	260	400	50		710		39	671		97	574	
Whitney J. J. McLean	3357	1087	Sixth	162				59	240				240		36	204		37	175	
Whitney J. J.	3357	1087	Fifth	Farm Lands				4	320				320		28	292		42	250	
Webb Dwight	3357	1087	Ninth	66 68				35	80				80		12	68		9	59	
Wolford Adam	3357	1087	Maple	Farm Lands				10	800				800		72	728		105	623	
same	3257	1087	Seventh	70				25												see W. J. Phelps (State)
same	3357	1087	Seventh	110				48	400				400		60	340		49	291	
same	3357 & 3357	2174	Seventh	198				75	800	100	50		950		120	830		120	710	
Governer John G. (Miss)	3351	1087	London	Farm Lands				8 50	680				680		61	619		89	530	
								58 75	\$ 1520	\$ 2000	\$ 200	\$ 2750		777	7953		1144	6809		
Total Corp. Lands								747 25	\$ 81240	\$ 81630	\$ 5650	\$ 4960	\$ 150470	560	11,522	139,508				



Assessment of Real Property in *the Town of Marysville.*

DESCRIPTION OF PROPERTY.

No. of Acres of Land Classified.

Arable and Plow Land. Meadow & Pasture Land. Uncultivated and Wood Land.

Value of all Buildings.

Houses. Mills. Other Buildings.

Total Value of Lots and Buildings.

Amount Added or Deducted by Co. Board of Equalization.

Total Value as Equalized by Co. Board.

Amount Added or Deducted by State Board of Equalization.

Total Value as Equalized by State Board.

REMARKS.

In Whose Name Assessed.

No. of Entry.

Original Quantity.

Original Proprietor.

Unincorporated Towns.

Feet Front.

Acres. H. Acres. H. Acres. H.

Dollars.

Dollars.

Dollars.

Dollars.

Added Dollars.

Deducted Dollars.

Dollars.

Added Dollars.

Deducted Dollars.

Dollars.

DESCRIPTION OF PROPERTY.

Value of Lots.

Value of all Buildings.

Total Value of Lots and Buildings.

Amount Added or Deducted by Co. Board of Equalization.

Total Value as Equalized by Co. Board.

Amount Added or Deducted by State Board of Equalization.

Total Value as Equalized by State Board.

REMARKS.

Main table with columns: In Whose Name Assessed, No. of In-Lot, No. of Out-Lot, What Part, Street, Feet, Street, Feet, Value of Lots (Dollars), Houses (Dollars), Mills (Dollars), Other Buildings (Dollars), Total Value of Lots and Buildings (Dollars), Amount Added or Deducted by Co. Board of Equalization (Added/Deducted Dollars), Total Value as Equalized by Co. Board (Dollars), Amount Added or Deducted by State Board of Equalization (Added/Deducted Dollars), Total Value as Equalized by State Board (Dollars), REMARKS.

In Whose Name Assessed.	DESCRIPTION OF PROPERTY.								Value of Lots. Dollars.	Value of all Buildings.			Total Value of Lots and Buildings. Dollars.	Amount Added or Deducted by Co. Board of Equalization.		Total Value as Equalized by Co. Board. Dollars.	Amount Added or Deducted by State Board of Equalization.		Total Value as Equalized by State Board. Dollars.	REMARKS.
	No. of In-Lot.	No. of Out-Lot.	What Part.	Street.	Feet.	Street.	Feet.	Houses.		Mills.	Other Buildings.	Added Dollars.		Deducted Dollars.	Added Dollars.		Deducted Dollars.			
								Dollars.		Dollars.	Dollars.									
Brannan Mary A.		26	1/2	Fifth	63	---	132	310	200			510	46	464	67	397				
Same	123		1/2	Oak	38 75	---	132	260	250			450	30	420	60	360				
Brannan J. C.	370		all	Smith	65	4th	140	200				200	30	170	24	146				
Beck Caroline M.		28	part	Fifth	55	---	175	270	450			720	40	680	98	582				
Same		28	part	Fifth	66	---	165	300	200			500	49	481	69	412				
Burroughs Fanny M.	308		1/2	Fifth	33	---	165 1/2	140	150			310	24	286	41	245				
Same	309		S. End	---	66	---	33	40				40	6	34	4	30				
Buffington B. V.		12	E part	Eighth	119	corner	24	350	400	100	50	850	60	840	121	719				
Same	76		NW Corner	Sixth	19	alley	40	230	150			380	34	346	50	296				
Butwick Fred. J.	336		all	Eighth	65	3th	127 50	260	450			710	39	671	97	574				
Butz Solomon	32		1/2	corner	42	---	132	600	250			850	94	786	113	673				
Same	36 x 37		part	Plum	40	---	132	200		100		300	30	270	39	231				
Bucher Walter B.	419		all	Fifth	66	---	149	300	350	50		700	49	681	98	583				
Buzner J. F.	189 7 1/2		1/2	seventh	66	---	165	300	350			650	49	631	91	540				
Borger J. L.	218-219-220 221		1/2	Eighth	66	alley	330	400	200			600	60	540	78	462				
Blum Lewis F.	169 165	39 441	part balance	Fifth	62 25	College	175	360	400		50	960	84	926	134	792				
Brodrick John M.	43	43	S part	ash	45 50	---	203 25	220	350	50		620	33	587	45	502				
Byles John V.	344		all	Eighth	66	---	166 75	260	250			460	39	421	61	360				
Crank Janet	440		all	sixth	66	---	165	100	250			350	15	335	48	287				
Crian Amelia	441		all	sixth	66	Cherry	134	100	300			400	15	385	53	330				
Cridwell Almira	84		1/2	plum	41 25	---	132	250	300			550	37	513	74	439				
Curt Rose A.	305		all	fourth	66	Wine	170	200	300			500	30	470	68	402				
Calloway Robert	241		N part	sycamore	50 46	---	150 75	80	100			180	12	168	24	144				
Cartmell Sarah C.	27		N side	Maple	22	Fourth	132	950	200			1050	180	900	130	770				
Cartmell William L.	412		all	Fifth	66	Wine	158	330	400			700	49	681	98	583				
Cartmell Rosabel	200 7 201		part	Walnut	61 75	---	132	270	350			720	55	665	96	569				
Cartmell Mary S.	194 7 195		W 1/2	Eighth	66	Alley	113	400	250			650	60	690	100	590				
Cartmell C.	139		1/2	Oak	41 25	---	132	210	350			560	31	529	76	453				
Cartmell Ella	413		all	Fifth	66	---	158	330	350			680	49	631	91	540				
Cole Dollie B.	14		all	Plum	82 50	---	132	250				250	37	213	30	183				
Same	15		all	Maple	82 50	---	132	1240	500			1740	186	1554	224	1330				
Same	23		all	Fourth	132	Plum	82 50	410	250			660	61	599	86	513				
Same	22		all	Maple	82 50	Fourth	132	1650	400			2050	247	1803	261	1542				
Coole W. H.	292-293 294		part	Maple	66	---	176	300	450	50		800	49	781	113	668				
Conrad Eli	334		all	Eighth	65	---	127 50	260	400	50		710	39	671	97	574				
Conrad L. G.		19 20	part	Maple	119	---	67 50	750	300	50		1300	142	1158	167	991				
Conrad Dacey L.	361		all	Smith	65	Oak	166 75	300	300			600	80	470	68	402				
Coats John B.	170 7 171		part	Fifth	82 50	College	165	820	300			1120	123	997	144	853				
Same	456		all	Maple	60	---	164	180	100			280	27	253	36	217				
								14820	10650	450		23720	100	2320	23700	3416	2284			

DESCRIPTION OF PROPERTY.

Value of Lots Dollars.

Value of all Buildings. Honeses. Mills. Other Buildings. Total Value of Lots and Buildings. Amount Added or Deducted by Co. Board of Equalization. Total Value as Equalized by Co. Board. Amount Added or Deducted by State Board of Equalization. Total Value as Equalized by State Board. REMARKS.

Table with columns: In Whose Name Assessed, No. of In-Lot, No. of Out-Lot, What Part, Street, Feet, Street, Feet, Value of Lots Dollars, Honeses, Mills, Other Buildings, Total Value of Lots and Buildings, Amount Added or Deducted by Co. Board of Equalization, Total Value as Equalized by Co. Board, Amount Added or Deducted by State Board of Equalization, Total Value as Equalized by State Board, REMARKS. Rows include names like Mary E. Cherry, David S. Clements, Lydia A. Clements, John Boder, etc.

Changed to 69 ft front

19810

10000 5400 2480 150 3427 32903 4757 28157

DESCRIPTION OF PROPERTY.

In Whose Name Assessed.	No. of In-Lot.	No. of Out-Lot.	What Part.	Street.	Feet.	Street.	Feet.	Value of Lots. Dollars.	Value of all Buildings.			Total Value of Lots and Buildings. Dollars.	Amount Added or Deducted by Co. Board of Equalization.		Total Value as Equalized by Co. Board. Dollars.	Amount Added or Deducted by State Board of Equalization.		Total Value as Equalized by State Board. Dollars.	REMARKS.
									Houses. Dollars.	Mills. Dollars.	Other Buildings. Dollars.		Added Dollars.	Deducted Dollars.		Added Dollars.	Deducted Dollars.		
Davis W. A.	385		all	Maple	36	Collins	132	260	250	50	560	39	521	75	446				
Same	386		all	Maple	46	---	132												
Same	387		S. side	Maple	5	---	132												
Church Samuel L.	338		W. side	Eighth	38	---	127	50	150	250	50	450	22	428	62	366			
b. b. & St. L. R. R. Co		46	part	Eighth	140	Plum	337	700				700	105	595	86	509			
Same		47	part	Eighth	173	---	300	500				500	75	425	61	364			
Same		48	part	8 <sup>th</sup> & 9 <sup>th</sup>	173	---	300	400				400	60	340	49	291			
Same		49	part	ninth	140	Oak	300	400				400	60	340	49	291			
Same		50	part	ninth	140	Oak	300	500				500	75	425	61	364			
Same		51	part	ninth	148	---	300	600				600	90	510	73	437			
Same	144 & 185		all	Chestnut	84	---	132	200				200	30	170	14	146			
Dolbear Samuel W.	247		all	Plum	66	---	132	20				20	3	17	2	15			
Same	248		all	plum	66	---	132	60				60	9	51	7	44			
Same	249		all	plum	66	---	132	40				40	6	34	4	30			
Same	250		all	plum	66	ninth	132	50				50	7	43	6	37			
Same	251		all	plum	66	ninth	132	60				60	9	51	7	44			
Same	252		all	plum	66	---	132	60				60	9	51	7	44			
Same	253		all	plum	66	---	132	60				60	9	51	7	44			
Same	254		all	plum	66	---	132	60				60	9	51	7	44			
Same	256		all	plum	66	Eleventh	132	50				50	7	43	6	37			
Same	257		all	plum	66	---	132	50				50	7	43	6	37			
Same	258		all	plum	66	---	132	50				50	7	43	6	37			
Dodge John K & C	176		all	sixth	66	alley	130	300	200		50	580	49	531	76	455			
Dunn Peter	408		all	sixth	85	---	136	340	300			640	51	589	85	504			
Dennis Robert	71		E. part	plum	82	ninth	44	330	300		150	780	49	731	105	626			
Donahoe Joseph N.	140 & 141		W. 1/2	Oak	92	---	66	350	300			650	52	598	86	512			
Davis Jerome E.	354 & 355		all	Myford	213	ninth	80	400	500		150	1050	60	990	143	847			
Davis J. J.	366		all	Milgrove	184	ninth	140	300	400			700	45	655	94	561			
Same	367		all	ninth	65	---	140												
Ell Abbie	61		part W 1/2	Plum	76	---	66	250	100			350	37	313	45	268			
Ell George	433		all	sixth	66	---	155	53	130	100		230	19	211	30	181			
Same	434		all	sixth	66	---	155	53	120			120	18	102	14	88			
Eckmier Henry	134		N 1/2	Oak	41	---	75	132	200		50	460	31	429	62	367			
Ellans Lucinda	5		part E 1/2	Shirley	20	---	62	78	100			100	15	85	12	73			
English L. S.	351		W. side	Eighth	50	Elm	166	75	250	100		350	30	320	46	274			
Same	374		all	ninth	65	---	140	200				200	30	170	24	146			
Same	375		E. side	ninth	39	---	140	110				110	16	94	13	81			
								7720	3200		550	4450	1140	10,050	1440	8610			
								7699	3000			11,190							
								150	200			400							

In Whose Name Assessed.	DESCRIPTION OF PROPERTY.							Value of Lots. Dollars.	Value of all Buildings.			Total Value of Lots and Buildings. Dollars.	Amount Added or Deducted by Co. Board of Equalization.		Total Value as Equalized by Co. Board. Dollars.	Amount Added or Deducted by State Board of Equalization.		Total Value as Equalized by State Board. Dollars.	REMARKS.
	No. of In-Lot.	No. of Out-Lot.	What Part.	Street.	Feet.	Street.	Feet.		Houses.	Mills.	Other Buildings.		Add. Dollars.	Deducted Dollars.		Add. Dollars.	Deducted Dollars.		
	Dollars.	Dollars.	Dollars.	Dollars.	Dollars.	Dollars.	Dollars.		Dollars.	Dollars.	Dollars.		Dollars.	Dollars.		Dollars.	Dollars.		
Fielis Mary	157+155		E 1/2	Fifth	66	Oak	165	660	400			1060	50	99	1011	146	865		
Fields J. W.	47+38		Middle	Fifth	25 50		124	1270	300			1570	254	1316	190	1126			
Fleck Edward		137+20	part	Court	62 50		132	250	300			550	50	45	555	80	475		
Fleck John S.		3	part	Fifth	71		165	1140	350		50	1540	171	1369	198	1171			
Fleck Fred. B.	331		all	Eighth	65	Elm	127 50	260	300			560	39	521	75	446			
Frazell Reuben	113+120		W. part - E 1/2	Fifth	25		165	300	100			400	45	355	51	304			
Fox George A.	51		N. W. part	Main	20 50	Fifth	57	2050			1600	3650	450	3200	464	2736	20 p. 100 ft. E. C.		
Fox Josephine	369		all	North	65		140	200	250			450	30	420	60	360			
Fox George E.		137+20	N. part	Court	38		132	150				150	22	128	18	110			
Fox George A. & E. W.		11	E. side	Court	127 50	Eighth	80	640	200			840	96	744	107	637			
Fox Emmanuel	328		all	Eighth	70		127 50	280	150			430	42	388	56	332			
Frazier George B.		137+20	Middle	Court	27		132	110	300			410	16	394	57	337			
Fuller Ann	148		all	Oak	82 50	Fourth	132	380				380	49	281	40	241	The values on these lots		
same	149		all	Oak	82 50		132	380	100			480	49	381	55	326	were transposed J.H.		
Fogarty John	132+133		W 1/2	Sixth	66	Oak	165	380				380	49	281	40	241			
Fencil John & Leonard	182		all	Seventh	120	Chestnut	135	650	450			1500	90	910	731	779			
same	183		all	Chestnut	135		132	500			50	550	75	475	68	407			
Fullington Walter C.	517+58		Lodge of the S. O. E. - Maryville Bank Building					300	800	300			800	300	500	72	428		
same	517+58		part	Main	23		75	2300			1700	4000	300	460	3840	556	3284	about 12' front on Alley	
same		2	E. side	Fifth	48		167	1770				1770	265	1505	217	1288			
same		2	E. side	Fourth	128		167	770	350		50	1170	50	115	1105	159	946		
same		347+35	N. part	Fourth	216	Alley	185	250			250	650	60	590	85	505			
Foley Thomas	314		all	Walnut	74	North	132	80	300			380	12	368	53	315			
same	316		N 1/2	Walnut	37		132	30				30	4	26	3	23			
Fuller Lucy S.	337		all	Eighth	65		127 50	260	450			660	39	621	75	546			
Fletcher Maria	265		all	Plum	66		132	60	100			160	9	151	21	130			
same	266		all	Plum	66	Fourth	132	60				60	9	51	7	44			
Farnum Jane	16		S. part	Main	25		132	300	250			550	45	505	73	432			
Fawn Julia D.	240		N. side	Sycamore	29		156 75	100	200		50	350	15	335	48	287			
same	241		S. side	Sycamore	19		156 75												
Freshwater Reuben	437		all	Sixth	66	Poplar	158 73	100				100	15	85	12	73			
Freshwater Anna L.	416		all	Fifth	66	Poplar	158 73	330	350			680	49	631	91	540			
Freshwater Amanda	431		all	Sixth	66	Cherry	158 73	100				100	15	85	12	73			
Freshwater Abraham	417		all	Fifth	66	Poplar	158 73	330			50	380	49	331	47	284			
Freeman Lewis	127		E. End	Sixth	40	Alley	79 50	200	200			450	30	420	60	360			
Fleck J. S. & R. S. Chapman		20	part	Main	178	Eighth	132	1250			1200	2950	187	2763	400	2363			
same		20	part	Eighth	125	London	127	380				380	57	323	46	277			
Fencil Peter	191+192		part	Oak	75		132	380	250			630	57	573	83	490			
								1860	6350	1200	4850	30500	450	3413	27,537	3956	23541		

Assessment of Lots in the Town of

Union County, Ohio, for the Year 1890.

In Whose Name Assessed.	DESCRIPTION OF PROPERTY.								Value of Lots. Dollars.	Value of all Buildings.			Total Value of Lots and Buildings. Dollars.	Amount Added or Deducted by Co. Board of Equalization.		Total Value as Equalized by Co. Board. Dollars.	Amount Added or Deducted by State Board of Equalization.		Total Value as Equalized by State Board. Dollars.	REMARKS.
	No. of In-Lot.	No. of Out-Lot.	What Part.	Street.	Feet.	Street.	Feet.	Houses.		Mills.	Other Buildings.	Added Dollars.		Deducted Dollars.	Added Dollars.		Deducted Dollars.			
								Dollars.		Dollars.	Dollars.	Dollars.		Dollars.	Dollars.		Dollars.			
Geefe Brewing Co	98		s. 1/2	Walnut	41 25		132	50			100	150	7	143	20	123				
Brown Samuel	192		s. side	Oak	48 75		132	240	100			340	36	304	44	260				
Green Elbridge		32	E. side	Fifth	41 25		165	250	250			500	37	463	67	396				
Green Catharine		28	W. part	Fifth	60		178	300	200			600	45	555	40	475				
Sunderman Elizabeth	33		middle	Main	41 50		132	2280		4000		6280	456	5824	343	4981				
same	477 38		part W 1/2	Fifth	17		106 50	850		1200		2050	170	1880	272	1608				
same	135		all	Walnut	82 50		132	500	350			850	75	775	112	663				
same	142		S. side	Oak	44	seventh	132	220	350			570	33	537	77	460				
Sunderman Anna M.	139		N. 1/2	Oak	41 25		132	210	200			410	31	379	54	325				
Beezooz Eliza	264		all	Plum	66		132	60	100			160	9	151	21	130				
Cassard Wesley	57		part N. side	Main	27 50		132	2470	330			2800	494	2306	334	1972				
same	210		all	Plum	82 50	Eight	132	500	500			1000	75	925	134	791				
same	211		S. side	alum	37 50		132	220		50		270	33	237	34	203				
Guthrie John		41	S. part	Sixth	65	Maple	15 5	380				380	49	281	40	241				
same	165		S. part	sixth	62	bottom	15 5	380		50		380	49	331	47	284				
Guthrie Effie B.	453		all	Maple	60		167	180				180	27	153	22	131				
Grabum R. D.	34		N. part	Main	43 50		132	1950	400			2350	390	1960	284	1676				
Gessler Elizabeth	126		S. part	Oak	48	Sixth	132	240	400			640	36	604	87	517				
Gibson Joseph & L. Elliott		28	W. part	Fifth	88		178	440	250			640	66	574	83	491				
Gresner J. W. & L. M.	358		all	Smith	65		166 75	200	400			600	30	570	52	488				
Houston G. & B. W. Hayes	51		S. part	Main	42 50		75	4250		2000		6250	1370	4880	707	4173	see map on lot - also an outlet to the alley 5 ft from lot			
Houston Christopher	51		part	Fifth	13 50		77 50	670		500		1170	222	948	187	811				
same	28		all	Main	82 50	Fourth	132	3300	100			3400	660	2740	377	2343				
same	477 38		part	Fifth	32		124	1650		200		1850	320	1480	214	1266				
same	52			Main	61 50	Fifth	112	7800		6000		13800	1560	2240	1770	10470				
same	424		all	Sixth	66		158 73	180				180	19	111	15	96				
same	425		all	Sixth	66		158 73	180				180	19	111	15	96				
same	428		all	Sixth	66		158 73	100				100	15	85	12	73				
same	435		all	Sixth	66		158 73	100				100	15	85	12	73				
same	436		all	Sixth	66	Poplar	158 73	100				100	15	85	12	73				
same	447		all	Poplar	87 78	alley	198	100				100	15	85	12	73				
Houston Christopher		7	part	Fourth	215		167	1070		50		1120	160	960	139	821				
same		7	part	Fifth	215		167	2000	1750			4750	450	4300	623	3677				
Howland Alexander	432		all	Sixth	66	None	158 73	140	250			390	21	369	53	316				
Hunt Maggie	195		part	Oak	52		132	260	200			460	39	421	61	360				
Howard Mary J.		6	part S 1/2	Sixth	55		165	380	450		150	980	49	881	127	754				
Henderson James A.	8		all	Court	82 50		132	500				500	75	425	61	364				
same	9		S. part	Main	79		132	790	400			1190	118	1072	155	917				
Henderson D. W.		38	S. W. part	Fourth	99	alley	66	100				100	15	85	12	83				
								36220		7130		14800	57620	7305	50315	7281	43854			



DESCRIPTION OF PROPERTY.

In Whose Name Assessed.	No. of In-Lot.	No. of Out-Lot.	DESCRIPTION OF PROPERTY.					Value of Lots. Dollars.	Value of all Buildings.			Amount Added or Deducted by Co. Board of Equalization. Dollars.	Total Value as Equalized by Co. Board. Dollars.	Amount Added or Deducted by State Board of Equalization. Dollars.	Total Value as Equalized by State Board. Dollars.	REMARKS.
			What Part.	Street.	Feet.	Street.	Feet.		Houses.	Mills.	Other Buildings.					
									Dollars.	Dollars.	Dollars.					
Kennedy Matthew	407		W 1/2	Sixth	32	---	165	100	100		200	15	185	26	159	
Kennedy Anna		29738	E. Side	7 <sup>th</sup>	59 50	Vine	334	450	250		700	68	632	71	541	
Kimbade James	78		all	Court	82 50	Seventh	132	1020	200	50	1270	178	1092	158	934	should be 8 1/2 feet in front
Kellogg Emeline	301		all	Chestnut	66	---	165	330	350		680	49	631	91	540	
King Mary E.	144		all	Walnut	82 50	Seventh	132	500	350		850	75	775	112	663	
King Mary E. Same	147		all	Oak	82 50	Seventh	132	410	250		660	61	599	86	513	
King Joanna	194795		E. part	Eighth	66	oak	113	400	300		700	60	640	92	548	
King Henry J.	47738		E. part	7 <sup>th</sup>	20	plum	127	1000	200		1200	200	1000	145	855	
Kinton Margaret		45	E. 1/2	Eighth	66	---	330	400	300		700	60	640	92	548	
Kyes Andrew	18		S. Side	Court	10	---	132	100			100	15	85	12	73	
Same	19		all	Court	82 50	Seventh	132	820	300		1120	300	820	118	702	
Same	235		all	Sycamore	66	alley	165	70			70	10	60	8	52	
Same	237		all	Sycamore	66	---	165	70			70	10	60	8	52	
Same	238		all	Sycamore	66	---	165	70			70	10	60	8	52	
Same	239		all	Sycamore	66	---	165	70			70	10	60	8	52	
Kane Anna	262		all	Plum	66	Seventh	132	60	150		210	9	201	29	172	
Kyle Catharine	259		all	Plum	66	---	132	40			40	6	34	4	30	
Same	260		all	Plum	66	---	132	50	150		200	7	193	27	166	
Same	261		all	Plum	66	Eleventh	132	60			60	9	51	7	44	
Same	282		all	Walnut	66	Eleventh	132	50			50	7	43	6	37	
Same	283		all	Walnut	66	---	132	40			40	6	34	4	30	
Same	284		all	Walnut	66	---	132	40			40	6	34	4	30	
Kiehlmann Conrad		28	S. E. part	Sixth	57 75	---	165	180	300		480	27	453	65	388	
Kelly Mary	263		all	Plum	66	---	132	60	150		210	9	201	29	172	
Kightlinger Lena S.	452		N 1/2	Maple	30 50	---	164	100			100	15	85	12	73	
Keller Anna	49		N. E. corner	7 <sup>th</sup>	22 75	alley	48 25	340	400		740	51	689	100	589	
Lovell George	181		all	Seventh	66	alley	158	380	100		480	49	381	55	326	
Leary Mary	279		all	Walnut	66	---	132	50			50	7	43	6	37	
Same	280		all	Walnut	66	---	132	50	150		200	7	193	27	166	
Same	281		all	Walnut	66	Eleventh	132	50			50	7	43	6	37	
Longbrake Levi L.	20		all	Court	82 50	Fourth	132	820	200		1020	123	897	130	767	
Longbrake S. M. & C. J. Cassie	39		S. Side	Massin	43 50	---	132	3700		5000	8700	740	7960	1154	6806	
Longbrake John M.	177		all	Seventh	60	---	132	300	150		450	45	405	58	347	
Long John & Ellen		23	all	Chestnut		---		330	250		580	49	531	76	455	
Long John		24	all	Chestnut		Seventh		330			330	49	281	40	241	
Long John Jr.	427		all	8 <sup>th</sup>	66	Poplar	158 73	120			120	18	102	14	88	
Long Mary	191		N 1/2	Oak	41 25	---	132	210	200		410	31	379	54	325	
								15120	4500	5050	32970	2398	20572	2960	17610	

In Whose Name Assessed.	DESCRIPTION OF PROPERTY.							Value of Lots. Dollars.	Value of all Buildings.			Total Value of Lots and Buildings. Dollars.	Amount Added or Deducted by Co. Board of Equalization.		Total Value as Equalized by Co. Board. Dollars.	Amount Added or Deducted by State Board of Equalization.		Total Value as Equalized by State Board. Dollars.	REMARKS.	
	No. of In-Lot.	No. of Out-Lot.	What Part.	Street.	Feet.	Street.	Feet.		Houses.	Mills.	Other Buildings.		Added Dollars.	Deducted Dollars.		Added Dollars.	Deducted Dollars.			
									Dollars.	Dollars.	Dollars.									
Lentz G. F.		52	N. part	Eighth	198	Chestnut	182	650												
Same	1157/118		W. side	Fifth	66	Alley	165	160												
Linzenmeier Lewis	138		all	Walnut	82 50		132	818												
Backmuller Margaret	27		S. side	Main	20		132	300												
Liggett Luther	36		Middle	Elm	45 37		132	210												
Same	38		N. side	Plum	41		132	200		600	800									
Liggett Abner		8	N. part	Third	66		132	210	250		50	400								
Lockwood M. F.		1	N. W.	Third	47 50		165	110	350			400								
Lawrence J. W. & Nancy	339		S. side	Eighth	42		127 50	170	200			270								
McCampbell Mary R.	361/352		part	Eighth	50		166 75	200	450			650								
McCampbell Samuel	40		Middle	Main	44 50		132	3340	1000			4340								
McCampbell John	1227/127		part	Walnut	41 25		132	250	250			500								
McCampbell James S.	357		all	North	65		166 75	200	600			800								
McAdams R. & N. L. Covfield	407		all	Sixth	62	Vine	165	180	200			380								
McAloud N. E.		1	W. part	Third	82 50		165	500	150		50	700								
McAloud S. N.		1	W. part	Third	82 50		165	250				250								
McBrody Robert	347		all	Eighth	65		166 75	260	400		50	710								
McCrack E. M. & W. J.	2597/270		pt. 289 all 290	Fifth	100	Cedar	166	600	250		100	950	30	90	890					
McClure John	233		all	Cycamore	66		165	100				100								
McFadden S. E.		1	Middle	Fourth	68		165	110	350			760								
Same		1	Middle	Third	68		165	200				200								
McKay Isabella	333		all	Eighth	65		127 50	260	300			560								
McKay George	348		all	Eighth	65		166 75	260	500			760								
Same	350		all	Eighth	65	Elm	166 75	260	350		50	660								
Same	59		S. side	Plum	40		132	400	400		50	850								
Mullen Joseph S.	338		E. side	Eighth	27		127 50	110	150			260								
Mullen Sarah	172		all	Fifth	66	Alley	158	520	250			770								
Mullen Charles L.		28	part	Fifth	41 50		165	210	100			310								
Mullen Lydia	1287/121		Middle	Sixth	44		165	260	400			660								
Mullen Rebecca	6		S. side	Court	41		132	250	250			450								
Mullen Lafayette	429		all	Sixth	66		158 75	100				100								
Morey Abbie	164		all	Sixth	66		165	330	400			730								
Same		43	part	Ash	144	Alley	203 25	720	200		100	1020								
Morey Henry W.		3	W. side	Sixth	66		165	400				400								
Same	51		E. end	Fifth	19 50	Alley	77 50	900		1400		2350								
Morey Roxey J.		43	S. part	Ash	44		203 25	220	250			570								
								15230												
									9100	1200	2700	23200	30	2619	25,641	3717	21924			

700  
500  
Old House removed  
Broken Lot 140.

In Whose Name Assessed.	No. of In-Lot.	No. of Out-Lot.	DESCRIPTION OF PROPERTY.				Value of Lots. Dollars.	Value of all Buildings.			Total Value of Lots and Buildings. Dollars.	Amount Added or Deducted by Co. Board of Equalization.		Total Value as Equalized by Co. Board. Dollars.	Amount Added or Deducted by State Board of Equalization.		Total Value as Equalized by State Board. Dollars.	REMARKS.
			What Part.	Street.	Feet.	Street.		Feet.	Houses.	Mills.		Other Buildings.	Added Dollars.		Deducted Dollars.	Added Dollars.		
Miller Daniel		9	S. part	Court	82 50	seventh	132	410	250		660	61	599	86	513			
Same		10	all	Court	82 50	alley	132	410	100	150	660	61	549	79	470			
Miller W. L. shall be 70		original lot 312	Robinsons adv.	Eighth	65		127 50	260	150	50	460	39	371	53	318			
Morelock J. J.	37		S. side	Main	20		132	1000	200		1200	200	1000	145	865			
same	58 & 63		part	Main	57 50		132	3000		2000	5000	600	4400	638	3762			
same	68 & 65		E. 1/2	sixth	66	alley	165	790	350		1140	118	1022	147	875			
same	83		S. side	plum	62		132	270	100		470	55	415	60	355			
same	205		all	Walnut	82 50	seventh	132	500	100		600	75	525	76	449			
Morelock J. J. & S. L. Sellen	56		all	court	82 50		132	3300	200		3500	843	2657	385	2272	1070	1210	
Mulen Charity A.		8	part		18		66	40			40	6	34	4	30			
Mowry Joanna D.	287-288 & 289		S. end	fifth	146	Maple	128	1020	400	50	1470	50	153	1367	198	1169		
Mursh Samuel	242		all	sycamore	66		165	60			60	9	51	7	44			
same	243		all	same	66		165	60			60	9	51	7	44			
same	244		all	same	66		165	60			60	9	51	7	44			
same	245		all	same	66		165	60			60	9	51	7	44			
same	246		all	sycamore	66		165	60			60	9	51	7	44			
Mitchell Isabel	128 & 121		W. end	sixth	44	alley	165	260	400		660	39	621	90	531			
Marks L. S. & Mary		52	part	chestnut	47		218	150	100		250	22	228	33	195			
Martin L. & R. Sammler	46		N. side	Main	21 25		132	2120		200	4220	100	424	4296	623	3673		
Martin Laurence	141 & 140		E. 1/2	seventh	66	alley	165	230	250		580	49	531	76	455			
Maloney Joanna	197		N. 1/2	oak	41 25	seventh	132	910	100		1010	31	279	40	239			
Mulford David	46		S. part	Main	63	fifth	112	7800			7800	1560	6240	404	5336			
same	90		S. 1/2	court	41 25	alley	132	230	500		730	49	781	113	668			
Marriott Sciota	457		all	Maple	60		164	180	250		530	27	503	72	431			
Murphy Michael	404		E. 1/2	sixth	32		136	100	100		200	15	185	26	159			
Melching Henry	225		all	sycamore	66 21		150 75	100	200	50	350	15	335	48	287			
Maddox John	71		Middle	sixth	44		82 50	220	250	50	520	33	487	70	417			
Maryville Ec. Light & Power Co.	270 & 271		W. End	plum	77	North	66	40		8000	5040	6	5034	729	4305			
Mulford Mary M.		2	N. side	fourth	41 50		165	250	400		650	37	613	88	525			
Marks Andrew M.	228		all	sycamore	66		165	150	100		250	15	185	26	159			
Mohr Rose A.	221		W. 1/2	Main	82 50	alley	66	300	200		500	45	455	65	390			
Nicely John		11	W. side	eighth	44		127 50	180	250		430	27	403	58	345			
Neville Mary	230		all	sycamore	66		165	100	100		200	15	185	26	159			
same	237		all	sycamore	66	alley	165	100	250		350	15	335	48	287			
Nicol John C.	125 & 124		W. 1/2	sixth	66	oak	165	330	350	100	780	49	731	105	626			
same	129 & 136		E. 1/2	sixth	66	Walnut	165	400	350		750	60	890	129	761			
Nichols Elizabeth W.	402		all	chestnut	83		185	250	250	50	550	37	513	74	439			
Nash Elizabeth P.	6		N. 1/2	court	41 25	third	132	210	250	100	560	31	529	76	453			
Noelp Anna Margaretta	193		N. 1/2	oak	41 25	eighth	132	210	100		310	31	279	40	239			
								26610	6850	5000	3050	4257	150	4888	37832	5465	32367	



DESCRIPTION OF PROPERTY.								Value of Lots.	Value of all Buildings.			Total Value of Lots and Buildings.	Amount Added or Deducted by Co. Board of Equalization.		Total Value as Equalized by Co. Board.		Amount Added or Deducted by State Board of Equalization.		Total Value as Equalized by State Board.	REMARKS.
In Whose Name Assessed.	No. of In-Lot.	No. of Out-Lot.	What Part.	Street.	Feet.	Street.	Feet.		Houses.	Mills.	Other Buildings.		Added Dollars.	Deducted Dollars.	Added Dollars.	Deducted Dollars.				
Robinson George P.	80		N. part	Court	49	--	132	540	400					81	859	124	735			
Robinson Margaret		197-20	part	Main	96	--	132	500	350	50				75	825	119	706			
Robinson William M.		45	W 1/2	Eighth	66	alley	330	400	450	50				60	840	121	719			
Robinson A. B.		7	W. side	Fifth	86	--	165	1000	500	50				150	1400	203	1197			
Same		7	W. side	Fourth	86	--	165	430	300					64	666	96	570			
Robinson A. B.		32	W 1/2	Fifth	41 25	--	165	250	100					37	313	45	268			
Same	64-57		parts	Main	64 50	--	132	3550		5000				710	7840	1136	6704			
Same	186		all	Eighth	132	alleys	82 50	50						12	68	9	59			
Robinson J. W.		17	E. End	Main	37	Seventh	77	250	100					37	313	45	268			
same		18	E. End	Main	82 50	--	132	440	100					66	474	68	406			
Same	57		Middle	Main	27 50	--	132	2200		1600				540	3260	472	2788			
Same	86		S 1/2	plum	41 25	--	132	280	200					37	413	59	354			
Same	215		S. Side	Main	36	--	132	360						54	306	44	262			
Same	216		all	Main	92 50	--	132	820		100				123	797	115	682			
Same	217		all	Main	82 50	Eighth	132	830	600					124	1306	189	1117			
Robinson J. W. & R. H. Woodrum	25		E. Part	Fourth	95 29	alley	70 66	480	500					67	883	128	755			
Same		30	E 1/2	Fifth	49 50	--	181 50	250	200					37	413	59	354			
Robinson Dell	114-119		E 1/2	Fifth	66	alley	165	660	400		50			99	1011	146	865			
Robinson N. P.		34-35	part	Fifth	66	--	145	580	250					79	751	108	643			
Robinson Martha A.	35		W 1/2	alley	82 50	--	66	140		100				21	219	31	188			
Same	48-37		part of W 1/2	Fifth	20	--	100	400		100				60	440	63	377			
Ricans Benjamin L.	39		N. side	Main	20	--	132	1200		2000				240	2960	429	2531			
Robinson G. L.		33-34	part	Fifth	62	--	145	500	450					75	875	126	749			
Round S. H.	310-312		part 310 part 312	Fifth	50	--	165 12	330	400					49	681	98	683			
Roney James H.	173		all	Fifth	54	Chestnut	175	480	550					64	916	132	784			
Same	174		N. part	Chestnut	41	--	87	120		50				18	152	22	130			
Roney R. S. & E. Parthemore	116-117		W 1/2	Fifth	66	Oak	165	530	800					79	1251	181	1070			
Randall Jane		4	N. E. part	Sixth	110	alley	165	1100	300					165	1235	178	1057			
Randall Laura E.	454		all	Maple	60	--	164	180	300					27	453	65	388			
Rodgers Nancy M.		35	S. W. part	Fifth	52	alley	145	410	200		100			61	647	94	553			
Reed Sherman	309		all	Fourth	66	--	132	180						27	153	22	131			
Reed Dyer	128-121		E 1/3	Sixth	44	Walnut	165	260	400					39	621	90	531			
Reed D. & S. Britz	48-37		part	Fifth	66	alley	133	1320			600			198	1722	249	1473			
Same	37		W. part	plum	33	--	66	170			50			25	195	28	167			
Reed Bross	359		all	N. mit	65	--	166 25	200	400					30	570	82	488			
Ryan Joseph J.	174		S. part	Chestnut	124	Sixth	115	450	400					67	783	113	670			
Rausch John	96		all	plum	82 50	Seventh	132	500	450		100			75	975	141	834			
Rausch J. & J. S. Schneider	50-59		W. part	Fifth	40	alley	113 50	2000	2500					400	4100	574	3526			
Rausch Solomon	113-120		E. side	Fifth	41 50	Walnut	165	500	200					75	725	105	620			
								24110	11700	10050	46660	4247	42423	6139	36384					

In Whose Name Assessed.	DESCRIPTION OF PROPERTY.								Value of Lots. Dollars.	Value of all Buildings.			Total Value of Lots and Buildings. Dollars.	Amount Added or Deducted by Co. Board of Equalization.		Total Value as Equalized by Co. Board. Dollars.	Amount Added or Deducted by State Board of Equalization.		Total Value as Equalized by State Board. Dollars.	REMARKS.	
	No. of In-Lot.	No. of Out-Lot.	What Part.	Street.	Feet.	Street.	Feet.	Houses.		Mills.	Other Buildings.	Added Dollars.		Deducted Dollars.	Dollars.		Added Dollars.	Deducted Dollars.			Dollars.
								Dollars.		Dollars.	Dollars.										
Roff Joseph & S. J.	123 & 126		S. part	oak	37		132	170				490		28	462	66	376				
Same	193		S 1/2	oak	41	Eighth	132	210				310		31	279	40	239				
Rodgers Jonathan		8	N. side	Third	47		165	140		50	540		21	519	75	444					
Rittenhouse S. J.		29	S.W. part	Fifth	62		167	310			310		46	264	38	226					
Reagle W. L.	349		all	Eighth	65		166 75	260	500	50	810		39	771	111	660					
Rodebaugh Ida M.		2	S. side	Fifth	40		167	760	350	50	1160	100	114	1146	66	980					
Rodebaugh H. A.	395		N. side	Maple	46		132	140			140		21	119	17	102					
Same	396		all	Maple	70	Eighth	132	210			210		31	179	25	154					
Russell James R.	178		all	Sixth	66	Chestnut	149	330	200		530		49	481	69	412					
Robinson Eliza J.	330		all	Eighth	80	Elm	147 50	320	450	50	820		48	772	111	661					
Robinson - Curry & Co.	187		all	alley	82 50		132	80			80		12	68	9	59					
Same	185		Planning Mill on R. R. Grounds + machinery							1000		1000			1000	145	655				
Smider Philip	2		all	plum	82 50	alley	132	180			180		27	153	22	131					
Same	3		all	Main	82 50	alley	132	580			580		87	493	71	422					
Same	10		all	Main	82 50		132	820	350		1170		123	1047	157	896					
Same	11		all	plum	82 50		132	280		50	330		37	263	38	225					
Same	29 & 32		all. 29 part 32	Court	83	Seventh	132	750	500	50	1550		142	1358	176	1162					
Same	33		N. side	Main	23 50		132	1170		2000	3170		234	2936	425	2531					
Same	271 & 270		S 1/2	Ninth	66	alley	132	50	100		150		7	143	20	123					
Smider Adam	353 & 12		parts	Eighth	75		166 75	300	350	50	700		45	655	94	561					
Smider Anna R. & C.		13 & 20	parts	Court	70	Eighth	132	350	250		600		52	548	79	469					
Sharrer D. & S.		3	N. side	Fifth	61		165	770	350	50	1370	50	145	1275	184	1091					
Shearer John H.	75		all	Main	82 50	Sixth	132	1650	2500		4150		247	3903	565	3338					
Shearer W. O.		6	N. side	Fifth	56		165	780	600	50	1380	50	109	1321	191	1130					
Same	175		all	Sixth	66	alley	165	330	400		730		49	681	93	583					
Same	364		all	Ninth	65		140	250			250		30	170	24	146					
Smith J. W.	27		part S 1/2	Main	22		132	880	200		1080		176	904	131	773					
Smith Julia E.	213		all	plum	82 50	seventh	132	500	250		750		75	675	97	578					
Smith William S.	32 & 59		parts	Fifth	33	plum	113 50	1650	2000		3650		770	2880	417	2463					
Same	302		all	Chestnut	66		165	330	250		580		49	531	76	455					
Same	303		all	Chestnut	66		165	330			330		49	281	40	241					
Smith Andrew	49		part	Fifth	19 33		48 25	380		400	780		57	723	104	619					
Same	403		all	Sixth	62		132	180	200		380		27	353	51	302					
Same	422		all	Sixth	66	Vine	150 12	200	150	50	400		30	370	53	317					
Same	423		all	Sixth	66		150 12	140			140		21	119	17	102					
Sherwood Caroline	115 & 118		S 1/2	Fifth	66	Oak	165	660	250		910		99	811	117	694					
Scott C. M.		6	N. side	Fifth	77		165	1160	600	50	1810		174	1636	237	1399					
Same	74		all	plum	82 50	Sixth	132	410		200	610		61	549	79	470					
Same	83		N. side	plum	20 50		132	120			120		18	102	14	88					
Schneider Michael	48 & 37		parts	Fifth	23	plum	160	690		400	1090		103	987	143	844					
Snyder Mary E.	189 & 188		S 1/2 part	seventh	33		165	160	100		260		24	236	34	202					
									1727			11650	1000	3550	3547	200	3507	32163	4640	27523	

In Whose Name Assessed.	DESCRIPTION OF PROPERTY.								Value of Lots. Dollars.	Value of all Buildings.			Total Value of Lots and Buildings.	Amount Added or Deducted by Co. Board of Equalization.		Total Value as Equalized by Co. Board.	Amount Added or Deducted by State Board of Equalization.		Total Value as Equalized by State Board.	REMARKS.
	No. of In-Lot.	No. of Out-Lot.	What Part.	Street.	Feet.	Street.	Feet.	Houses.		Mills.	Other Buildings.	Added Dollars.		Deducted Dollars.	Added Dollars.		Deducted Dollars.			
Speakman Hays	204		S. Side	Walnut	10		132	60						7	51		7	44		
Speakman Maggie E.	203		all	Walnut	82	50	132	850	800					75	725		105	620		
Sellers George L.	51		part S. 1/2	Fifth	20		54 50	1000		750				360	1390		201	1189	Drop on lot 200.	
Same	82		part S. 1/2	Main	36	50	132	1120		100				63	457		66	391		
Same	87		all	Main	82	50	132	820	400					123	1097		159	938		
Sellers John L.	31		N. part	Court	54	33	132	810	400					121	1089		157	932		
Southard J. M.		6	N. side	Fifth	90		165	1260	800		50			189	1421		205	1216		
Same	62		all	plum	82	50	132	660	400		200			99	1161		168	993		
Same	63		S. side	Main	43		132	2150	600					430	2320		336	1984		
Southard Charles W.	52		S. side	Main	20	50	132	2050			1000			410	3240		469	2771		
Southwick S. C.		25	E. end		60		66	100						15	85		12	73	Lot 66 x 66	
Same		27	all	Fifth	66		132 50	330	350					49	631		91	540	top 66 x 132	
Southwick E. R.	409		all	Sixth	85		136	340	400					51	689		99	590		
Same	410		all	Sixth	75		136	300	400		50			45	705		102	603		
Same	411		all	Sixth	72		136	290	150					42	388		56	332		
Smart Catharine		6	N. W.	Fifth	74		165	870	260					133	1007		146	861		
Smart John S.	352		E. side	Eighth	50		166 75	200	300		50			30	520		75	445		
Sager Fred. J.	53		part N. 1/2	Fifth	18		82 50	900		1600				180	2320		336	1984		
Schlagel Christian	49		1/2 Div 4	Fifth	22	75	48 25	340	400					51	689		99	590		
Schlagel Lisette	100		all	Oak	82	50	132	40						6	34		4	30		
Same	101		all	Oak	82	50	132	60						9	51		7	44		
Same	108		all	Oak	82	50	132	100			100			15	185		26	159		
Same	109		all	Oak	82	50	Fourth	132	350		50			36	604		87	517		
Stuart Elsie B.		5	N. side	Sixth	30		150	180	200					27	353		57	302		
Stack Israel	448		W. part	Cherry	462		Columbus	386	450				50	75	1025		147	878		
Same	448		E. part	Columbus	136		R. R.	216 50	150					30	320		46	274	1/2 H. distance	
Scheiderer George	49		part	Fifth	22	75	48 25	450		500				67	883		128	765		
Sabin John F.	<del>277</del>	277	parts	Fifth	84		195	1350	300		100			202	1548		224	1324	add 50 in small back	
Shuler David	365		all	North	67		Maple	166 75	200					30	170		24	146		
Schepfer Margaret		28	S. side	Sixth	57	75	150	180	250					27	403		58	345		
Spurling Allie M.		287	parts	Fourth	84		137	300	450					75	875		126	749	deduct 50 in small back	
St John Mary	3047306		parts	Fifth	39		165 12	200	250					30	420		60	360		
Sammler Robert	122		N. side	Walnut	50		132	300	450					45	705		102	603		
Shaner Maud W.	73		E. 1/2	Sixth	44 25		alley	82 50	300					102	598		56	512	deduct 50, add 100 for 100 ft	
Staley Isaac	390		all	Maple	62	50	132	200	250					30	420		60	360		
Shirk James	162		all	Sixth	66		165	370	450		100			98	822		119	703	should be 66 feet front	
Sherman James & Harriet	79		all	Court	82	50	132	820	500		50			123	1247		179	1068		
Saygrover George	313		all	Fourth	66		165	200	150					30	320		46	274		
Stattery Patrick	430		all	Sixth	66		150 12	100						15	85		12	73		
Scheiderer Justus		21	N. W. part	Fifth	65	50	Chestnut	132	400		50			60	590		85	505		
Same	438		all	Sixth	66		150 12	100						15	85		12	73		
Same	439		all	Sixth	66		150 12	100						15	85		12	73		
Stump Sarah	388		all	Maple	66		132	200	100					30	270		39	231		
Shields Thomas P.		31	E. 1/2	Fifth	42	50	alley	165	250					37	213		30	183		
Smith Elon E.	90		N. 1/2	Court	41	25	132	330	400					49	681		98	583		
Snodgrass Hannah Heir	41		N. side	Court	3	50		40						6	34		4	30		
								31420	9850		5450		36720	50	3759	33011	4761	24250		



Assessment of Lots in the Town of

Union County, Ohio, for the Year 1890.

In Whose Name Assessed.	DESCRIPTION OF PROPERTY.							Value of Lots. Dollars.	Value of all Buildings.			Total Value of Lots and Buildings. Dollars.	Amount Added or Deducted by Co. Board of Equalization.		Total Value as Equalized by Co. Board. Dollars.	Amount Added or Deducted by State Board of Equalization.		Total Value as Equalized by State Board. Dollars.	REMARKS.
	No. of In-Lot.	No. of Out-Lot.	What Part.	Street.	Feet.	Street.	Feet.		Houses. Dollars.	Mills. Dollars.	Other Buildings. Dollars.		Added Dollars.	Deducted Dollars.		Added Dollars.	Deducted Dollars.		
Thompson Moses	110		all	Oak	82 50	Fourth	132	330					49	281		40	241		
same	111		all	Walnut	82 50	Fourth	132	330					49	281		40	241		
same	208		all	Plum	82 50	—	132	500	250	50	850		75	775		112	663		
Thompson Alvin	41		part	corn	25	—	58 67	500		250	750		75	675		97	578	Rudolph	
same	44 + 41		part	Fifth	51 67	corn	98 50	280		240	4980		516	4464		646	3418		
same	41		part	corn	41	—	132	620	300	50	970		93	877		128	750	old house	
Thompson J. H. & L. A.	307		all	Fourth	66	—	165	200			200		30	170		24	146		
Jaylor Eliza E.		20	S. part	Eighth	91	Main	141	250	150		400		37	363		52	311		
Jaylor Andrew		29	part S. side	Fifth	61	—	167	310	50	50	860		46	814		118	696		
Jilton J. W.		3	part N. W.	Fifth	50	—	165	1110	250		1490		341	1149		166	983	should be 50 feet	
same	223		N. part	Sycamore	38	—	90 75	80	150		230		12	218		31	197		
same	224		all	Sycamore	69 46	—	156 75	100			100		15	85		17	73		
same	306		S. part	Fifth	39	—	165	200	100		300		30	270		39	231		
Thomas John H.	141		part N. W.	seventh	66	Oak	73	330	200		530		49	481		69	412		
Taborn D. H.	229		all	Sycamore	66	—	165	100	350		450		15	385		55	330		
Thomas and Rice		48		Miscellaneous on R.R. grounds						300	300			300		43	257		
Taborn James B. & Ch. J.	312		E. side	Fifth	52	—	165	250	200		450		37	413		59	354		
Jilton Jas W.	72 + 61		West	Fifth	66	Plum	29	300	200		500		45	505		73	432		
Wardman Susan B.	179		all	seventh	100	Chestnut	160	500	250	50	900		75	825		119	706		
Vanbrimmer Joshua	137		all	Walnut	82 50	—	132	500			500		75	425		61	364		
Winget J. M.	57		part S. W.	Main	22 50	—	132	1870		1800	3320		314	3056		442	2614		
same	218		W. W.	Main	82 50	Eighth	66	400			400		60	340		49	291		
same	219 + 220		W. W.	Main	165	—	66	630	330	50	1080		94	936		135	401		
Winget William M.	296		all	Fourth	66	botlage	165	330	400	50	780	100	49	831		120	711		
Woodburn James	85		all	Plum	82 50	—	132	500	300		1000		75	925		134	791		
same	129 + 136		W. W.	Eighth	66	alley	165	400	400	50	850	50	67	833		120	713	added	
Woodburn S. B.	73		W. W.	Plum	82 50	Seyth	66	400	450		850		60	790		114	676		
same	84		N. W.	Plum	41 65	—	132	250	50		300		37	263		38	225		
same	201		S. side	Walnut	60 75	Eighth	132	370	250		620		55	565		81	484		
same	207		all	Plum	82 50	—	132	500	400		900		75	825		119	706		
Woodburn R. L.		2	part of S. W.	Fifth	83 50	—	165	1500		1500			225	1275		184	1091		
same		2	part of N. W.	Fourth	42	—	165	250	250		500		37	463		67	396		
same		6	part	Seyth	44	—	165	260	300		560		39	521		75	446		
same		6	part	Seyth	44	—	165	260	300		560		39	521		75	446		
same	168 + 6		part	Seyth	44	—	165	260	300		560		39	521		75	446		
same		52	part of S. W.	Chestnut	50 30	—	218 66	150	100		250		22	228		33	195		
								1710 + 1650	7300 + 2700	5100 + 29400	150 2951 26,649		3844	228 85					

In Whose Name Assessed.	No. of In-Lot.	No. of Out-Lot.	DESCRIPTION OF PROPERTY.				Value of Lots. Dollars.	Value of all Buildings.			Total Value of Lots and Buildings. Dollars.	Amount Added or Deducted by Co. Board of Equalization.		Total Value as Equalized by Co. Board. Dollars.	Amount Added or Deducted by State Board of Equalization.		Total Value as Equalized by State Board. Dollars.	REMARKS.	
			What Part.	Street.	Feet.	Street.		Feet.	Houses.	Mills.		Other Buildings.	Added Dollars.		Deducted Dollars.	Added Dollars.			Deducted Dollars.
									Dollars.	Dollars.		Dollars.							
Woodburn R. L.	294-295 & 292		parts	Maple	70	Fourth	179 50	350	100			750	52	698	101	597			
same	304		W. part	Depth	54	Nine	165 12	250				500	37	463	67	396			
same	311		all	Fourth	66	---	165 12	200				200	30	170	24	146			
Wood Margaret	70		E. side	Main	36	South	132	1440		200	1640	288	1352	195	1157				
Wood John K.		3	N. side	Fifth	63	---	165	1140	1000	50	1590	50	176	1469	212	1257			
same	58		part of 1/2	Main	24 25	---	132	2180			1200	3380	436	2944	426	2518	24 1/2 foot back 7 1/2 feet 14 foot front on alley		
Wood Kyle & Catherine	346		all	South	67	Maple	166 75	270	400		670	40	630	91	539				
Wood William F.	7		all	Court	82 50	---	132	470	1150		150	1040	73	967	140	427			
Whitney S. J.		4	W. 1/2	South	110	---	350	880	600		200	1680	132	1548	224	1324			
same	53		E. end	Fifth	40	---	82 50	2000		5000	7000	400	6600	957	5643				
Whitney S. J. & Co	45		S. part	Main	62	Depth	112	7800		6000	13800	15600	2240	1769	10471				
Whitpley James B.	47 & 38		part of 1/2	Main	20	---	124	1500		300	1200	200	1100	159	941				
same	45		N. side	Main	20 50	---	132	2080		1200	3280	410	2840	411	2429				
same	280		all	Fifth	61	Maple	166 50	350	600		1100	100	75	1125	162	963			
same	378		all	North	67	Maple	140	200			200	30	170	24	146				
Whitpley Mary S.		8	N. E. part	Third	190	---	165	580	200		780	87	693	100	593				
Whitpley J. B. & F. D. Arthur	53		W. end	Depth	20	Court	82 50	1000		1800	2800	200	2600	377	2223				
Watts J. J.	592		all	Maple	70	North	132	210			210	31	179	25	134				
same	393		S. side	Maple	48 67	---	132	180			180	19	111	16	95				
Watts Almina L.	81		E. side	Main	79	---	132	1180		1800	2980	377	2603	377	2226				
Wharton Thomas	88		all	Main	82 50	---	132	780	400		1180	112	1038	150	888				
Wharton Mary J.	268		all	Main	66	---	132	80			80	7	43	6	37				
same	209		all	Main	66	Depth	132	160			160	24	136	19	117				
Wharton J. S.	5		E. end	Third	20	alley	78 50	100	200		300	15	285	41	244				
Welsh Mary E.	10		N. side	Main	54 50	---	132	650	250		900	97	803	116	687				
Welsh Robert	125 & 124		E 1/2	South	66	alley	165	330	150		480	49	431	62	369				
Welch Ira & Susan S.	211		N. side	Main	45	---	132	270	200		470	40	430	62	368				
Wright Jackson	5		part of 1/2	Third	20	---	78 50	100	100		200	15	185	26	159				
Wright L. D.	49		W. part	Main	42 25	Depth	23 67	610		600	1210	91	1119	160	959				
Widdien Elizabeth	18		N. side	Court	72 50	---	132	430	150		580	64	466	67	399				
Wilson Thomas	40		N. side	Main	19	---	132	1240		600	1840	248	1592	230	1362				
Webb Saphie	30		all	Court	82 50	Fourth	132	770	350		1340	148	1192	172	1020				
Westlake Josiah	282		E. part	Third	82 50	---	165	250	150		400	37	363	52	311				
Webber William		3	S. side	South	66	---	165	400	400		800	60	740	107	633				
same	40		S. side	Main	19 50	---	132	1750		1000	2750	350	2400	348	2052				
same	53		middle	Fifth	20	---	82 50	1000		1200	2200	200	2000	290	1710				
Wagner Conrad & Matilda	399		all	North	78	---	165	160	150		310	24	286	41	245				
Wagner Conrad	400		all	Chestnut	66	North	148 50	200	250		450	30	420	60	360				
Wendler Mary		1 & 8	part	Fourth	68	---	165	410	400		810	61	749	108	641				
Wolf George M.	33		S. part	Main	21 50	---	132	1290	110		1400	288	1142	165	977				
same	143		all	Walnut	82 50	Seventh	132	800	200	50	850	75	775	112	663				
Wrester Cherry		4	part	South	110	---	165	1100	1200		2300	165	2135	308	1827				
								86890	8010		21300	65700	150	6818	59,232	8559	50673		

In Whose Name Assessed.	DESCRIPTION OF PROPERTY.							Value of Lots. Dollars.	Value of all Buildings.			Total Value of Lots and Buildings. Dollars.	Amount Added or Deducted by Co. Board of Equalization.		Total Value as Equalized by Co. Board. Dollars.	Amount Added or Deducted by State Board of Equalization.		Total Value as Equalized by State Board. Dollars.	REMARKS.
	No. of In-Lot.	No. of Out-Lot.	What Part.	Street.	Feet.	Street.	Feet.		Houses. Dollars.	Mills. Dollars.	Other Buildings. Dollars.		Added Dollars.	Deducted Dollars.		Added Dollars.	Deducted Dollars.		
Woolley Ellen	32		part N 1/2	Grant	39 75		132	870	350		940		88	852	123	729			
Williams Hurrell J.	168		N. part	South	66		165	330	200		530		49	481	69	412			
same	170 & 171		part	Fifth	100		165	1110	480		1560		166	1394	201	1193			
Warner Anna May	49		Middle	Fifth	22 50		48 25	450		800	950		67	883	128	753			
Weld Fannie C.		1	E. side	Fourth	64	Alley	165	410	450	50	910	100	61	979	137	812			
same		1	E. side	Third	64	Alley	165	200			300		30	170	24	146			
Woodruff Sarah A.		26	N 1/2	Fifth	69 75		132	350	150		500		52	448	64	384			
same		35	S. E. part	Fifth	52		145	410	300		710		61	649	94	555			
Winters Lucy M.	231		all	Spokane	66		165	100	100		200		15	185	26	159			
Watts L. H.		9	S. W. part	Fourth	140		165	700	200	50	750		105	845	122	723			
Williams S. C.	342		all	Eighth	65		166 25	260	480		710		39	671	97	574			
Walters David	426		all	South	66	Poplar	150 12	150	150		250		19	261	37	224			
Walker Martin L.		14	N 1/2	Corner	55 11		132	220	500		720	50	40	730	105	625			
Whelpley J. B. + E. L. Price	339		W. side	Eighth	22 50		127 50	160	300		460		24	436	63	373			
same	340		E. side	Eighth	7 50		127 50												
Wilgus H. C.	332		all	Eighth	65		127 50	260	400	50	710		39	671	97	574			
Wharton C. E.	452		S 1/2	Maple	30		164	100	200		300		15	285	41	244			
same	449		part	Main	81 50	Head	132	650	100		750		97	653	94	559			
same	71		N 1/2	South	44		82 50	220		150	270		33	337	48	289			
same		52	S. part	West	14	North	220	50			50		7	43	6	37			
See Deane Evans J.	307		all	North	65		165	360	300		660		54	606	87	519	See T. J. Davis		
same		33	Middle	Fifth	60		165	360	300		660		54	606	87	519			
Yates Thomas	315		all	Oak	74	North	133	80			80		12	68	9	59			
same	317		all	Oak	74		133	60			60		9	51	7	44			
same	319		all	Oak	74		133	50			50		7	43	6	37			
same	320		all	Walnut	74		133	50			50		7	43	6	37			
same	321		all	Oak	74		133	50			50		7	43	6	37			
same	322		all	Walnut	74		133	50			50		7	43	6	37			
same	323		all	Oak	74		133	50	200		250		7	243	35	208			
same	324		all	Walnut	74		133	40			40		6	34	4	30			
same	325		all	Oak	74		133	40			40		6	34	4	30			
same	326		all	Walnut	74		133	40			40		6	34	4	30			
same	327		all	Oak	74		133	40			40		6	34	4	30			
Yonkers C. E.	393		N. 1/2	Maple	23 33		132	70			70		10	60	8	52			
same	394		all	Maple	70		132	210	250		460		31	429	62	367			
same	395		S 1/2	Maple	23 33		132	70			70		10	60	8	52			
								7960	5050	800	13810	150	1192	12768	1632	10936			

No. of In-Lot No. of Out-Lot

In Whose Name Assessed.	DESCRIPTION OF PROPERTY.							Value of Lots. Dollars.	Value of all Buildings.			Total Value of Lots and Buildings. Dollars.	Amount Added or Deducted by Co. Board of Equalization.		Total Value as Equalized by Co. Board. Dollars.	Amount Added or Deducted by State Board of Equalization.		Total Value as Equalized by State Board. Dollars.	REMARKS.
	No. of In-Lot.	No. of Out-Lot.	What Part.	Street.	Feet.	Street.	Feet.		Houses. Dollars.	Mills. Dollars.	Other Buildings. Dollars.		Added Dollars.	Deducted Dollars.		Added Dollars.	Deducted Dollars.		
Zwerner J. G.	60		all	plum	82	50	---	132			450	1110	99	1011	146	465			
same	145		S. side	Walnut	7	10	---	99											
same	152		E. part	Walnut	82	50	---	99		50	500	67	433	62	371				
same	160 & 153		E 1/2	Fifth	60		Walnut	165	1100		1200	120	1080	156	924				
Zwerner George P.	190		all	Oak	82	50	S. sixth	132	450		860	61	799	115	684				
Bagle F. S. J.	131		all	oak	82	50	S. sixth	132	100		570	61	449	65	384				
Zellner Valentine	406		all	Sixth	62		---	165	200	50	400	27	403	58	345				
same	444		all	vine	83	42	---	165			100	15	85	12	73				
Zellner Elizabeth	442		all	vine	66		ally	165			120	18	102	14	88				
same	443		all	vine	66		---	165			110	16	94	13	81				
same	445		all	poplar	66		ally	165			100	15	85	12	73				
same	446		all	poplar	33	48	---	165			80	12	68	9	59				
								3420	1150	550	5120	511	4609	662	3947				
Total of Lots & buildings								1336.970 3420.00	139840 123700	10300 226500	157160-1980	59995	533.595						

**PARIS TP.  
UNION COUNTY  
1890**